

BEHAVIORAL CARE SOLUTIONS JSP20-05

BEHAVIORAL CARE SOLUTIONS JSP20-05

Consideration at the request of Behavioral Care Solutions, for Preliminary Site Plan and Stormwater Management Plan approval. The subject property is located in Section 1, south of Fourteen Mile Road and west of Haggerty Road, and is zoned OST, Office Service Technology. The applicant is proposing to construct an addition to the existing building, resulting in a 6,329 square foot building. The applicant is seeking to continue a stand-alone drive-through ATM under a lease agreement with the previous owner and use as a bank.

Required Action

Approval/denial of the Preliminary Site Plan and Stormwater Management Plan

REVIEW	RESULT	DATE	COMMENTS
			 Planning Commission consideration of ATM as an existing non-conforming use on the site. Zoning Board of Appeals variances required related to the ATM drive- through:
Planning	Approval recommended	4-13-20	 Drive-through lane not separated from egress lane. Drive-through lane encroaching into side yard parking setback. Drive-through bypass lane of 16 feet where 18 feet is required. May also require variance for not having minimum of 3 stacking spaces. Items to be addressed on the Final Site Plan submittal
Engineering	Approval recommended	4-9-20	Items to be addressed on the Final Site Plan submittal
Landscaping	Approval recommended	3-24-20	 Waiver for lack of greenbelt between parking and property line. Supported by staff as existing condition. Waiver for lack of greenbelt berm and all landscaping. Supported by staff as existing condition. Waiver for deficiency in perimeter trees provided. Supported. Waiver for parking bay greater than 15 spaces. Supported by staff as existing condition. Items to be addressed on the Final Site Plan submittal
Traffic	Approval	4-9-20	Items to be addressed on the Final

	recommended		Site Plan
Façade	Approval recommended	4-7-20	Full compliance with Façade Ordinance
Fire	Approval recommended	4-2-20	Meets Fire Department standards

MOTION SHEET

Approval - Preliminary Site Plan

In the matter of Behavioral Care Solutions, JSP20-05, motion to **approve** the <u>Preliminary</u> <u>Site Plan</u> based on and subject to the following:

- a. Planning Commission determination the ATM use may continue as an existing non-conforming use of the site;
- b. Continued operation of the ATM is subject to the Zoning Board of Appeals granting the necessary variances for the drive-through requirements found in Section 5.3.11 as follows:
 - 1. Drive-through lane not separated from egress lane.
 - 2. Drive-through lane encroaching into side yard parking setback.
 - 3. Drive-through bypass lane of 16 feet where 18 feet is required.
 - 4. May also require variance for not having a minimum of 3 stacking spaces.
- c. Landscape waiver for lack of greenbelt between parking and property line because this is an existing condition of the site, which is hereby granted;
- d. Landscape waiver for lack of greenbelt berm and all landscaping because this is an existing condition of the site, which is hereby granted;
- e. Landscape waiver for deficiency in perimeter trees provided due to existing site conditions and the presence of utility easement, which is hereby granted;
- f. Landscape waiver for parking bay greater than 15 spaces because this is an existing condition of the site, which is hereby granted;
- g. The findings of compliance with Ordinance standards in the staff and consultant review letters and the conditions and the items listed in those letters being addressed on the Final Site Plan; and
- h. (additional conditions here if any)

(This motion is made because the plan is otherwise in compliance with Article 3, Article 4, and Article 5 of the Zoning Ordinance and all other applicable provisions of the Ordinance.)

-AND-

Approval - Stormwater Management Plan

In the matter of Behavioral Care Solutions, JSP20-05, motion to **approve** the <u>Stormwater Management Plan</u>, subject to:

- a. The findings of compliance with Ordinance standards in the staff and consultant review letters and the conditions and items listed in those letters being addressed on the Final Site Plan: and
- b. (additional conditions here if any)


(This motion is made because the plan is otherwise in compliance with Chapter 11 of the Code of Ordinances and all other applicable provisions of the Ordinance.)

- OR -

Denial - Preliminary Site Plan

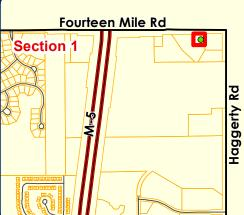
In the matter of Behavioral Care Solutions, JSP20-05, motion to **deny** the <u>Preliminary Site</u> <u>Plan</u> ..._(because the plan is not in compliance with Article 3, Article 4, and Article 5 of the Zoning Ordinance and all other applicable provisions of the Ordinance.)

Management P	of Behavioral Care <u>Plan</u> (because	e Solutions, JS the plan is no	t in complian	ce with Chapt	Stormwater er 11 of the
Code of Ordina	nces and all other	арріісаріе рі	OVISIONS OF THE	Ordinarice.)	

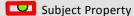


JSP20-05 BEHAVIORAL CARE SOLUTIONS LOCATION





LEGEND





City of Novi

Dept. of Community Development City Hall / Civic Center 45175 W Ten Mile Rd Novi, MI 48375 cityofnovi.org

Map Author: Lindsay Bell Date: 4/30/2020 Project: JSP 20-05 BCS Version #: 1

Feet 0 25 50 100 150



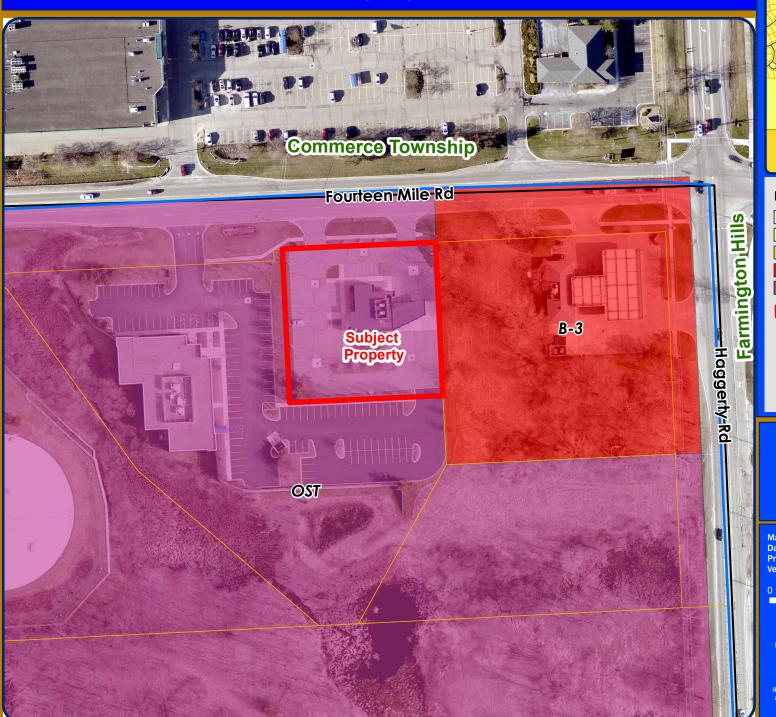
1 inch = 125 feet

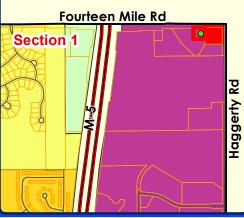
MAP INTERPRETATION NOTICE

Map information depicted is not intended to replace or substitute for any official or primary source. This map was intended to meet National Map Accuracy Standards and use the most recent, accurate sources available to the people of the City of Novi. Boundary measurements and area calculations are approximate and should not be construed as survey measurements performed by a licensed Michigan Surveyor as defined in Michigan Public Act 132 of 1970 as amended. Please contact the City GIS Manager to confirm source and accuracy information related to this map.

JSP20-05 BEHAVIORAL CARE SOLUTIONS

ZONING





LEGEND

R-A: Residential Acreage

R-2: One-Family Residential

RM-1: Low-Density Multiple Family

B-3: General Business District

OST: Office Service Technology

Subject Property



City of Novi

Dept. of Community Development City Hall / Civic Center 45175 W Ten Mile Rd Novi, MI 48375 cityofnovi.org

Map Author: Lindsay Bell Date: 4/30/2020 Project: JSP 20-05 BCS Version #: 1

Feet 0 25 50 100 150



1 inch = 125 feet

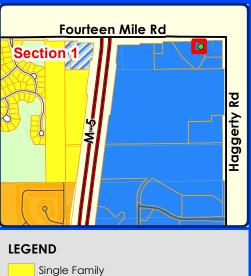
MAP INTERPRETATION NOTICE

Map information depicted is not intended to replace or substitute for any official or primary source. This map was intended to meet National Map Accuracy Standards and use the most recent, accurate sources available to the people of the City of Novi. Boundary measurements and area calculations are approximate and should not be construed as survey measurements performed by a licensed Michigan Surveyor as defined in Michigan Public Act 132 of 1970 as amended. Please contact the City GIS Manager to confirm source and accuracy information related to this map.

JSP20-05 BEHAVIORAL CARE SOLUTIONS

FUTURE LAND USE





Multiple Family

Community Office

Office Research Development Technolog

Private Park

Subject Property



City of Novi

Dept. of Community Development City Hall / Civic Center 45175 W Ten Mile Rd Novi, MI 48375 cityofnovi.org

Map Author: Lindsay Bell Date: 4/30/2020 Project: JSP 20-05 BCS Version #: 1

0 25 50 100



1 inch = 125 feet

MAP INTERPRETATION NOTICE

Map information depicted is not intended to replace or substitute for Map information depicted is not intended to replace or substitute for any official or primary source. This map was intended to meet National Map Accuracy Standards and use the most recent, accurate sources available to the people of the City of Novi. Boundary measurements and area calculations are approximate and should not be construed as survey measurements performed by a licensed Michigan Surveyor as defined in Michigan Public Act 132 of 1970 as amended. Please contact the City GIS Manager to confirm source and accuracy information related to this map.

JSP20-05 BEHAVIORAL CARE SOLUTIONS

NATURAL FEATURES





LEGEND



WETLANDS



WOODLANDS



Subject Property



City of Novi

Dept. of Community Development City Hall / Civic Center 45175 W Ten Mile Rd Novi, MI 48375 cityofnovi.org

Map Author: Lindsay Bell Date: 4/30/2020 Project: JSP 20-05 BCS Version #: 1


Feet 150 0 25 50 100

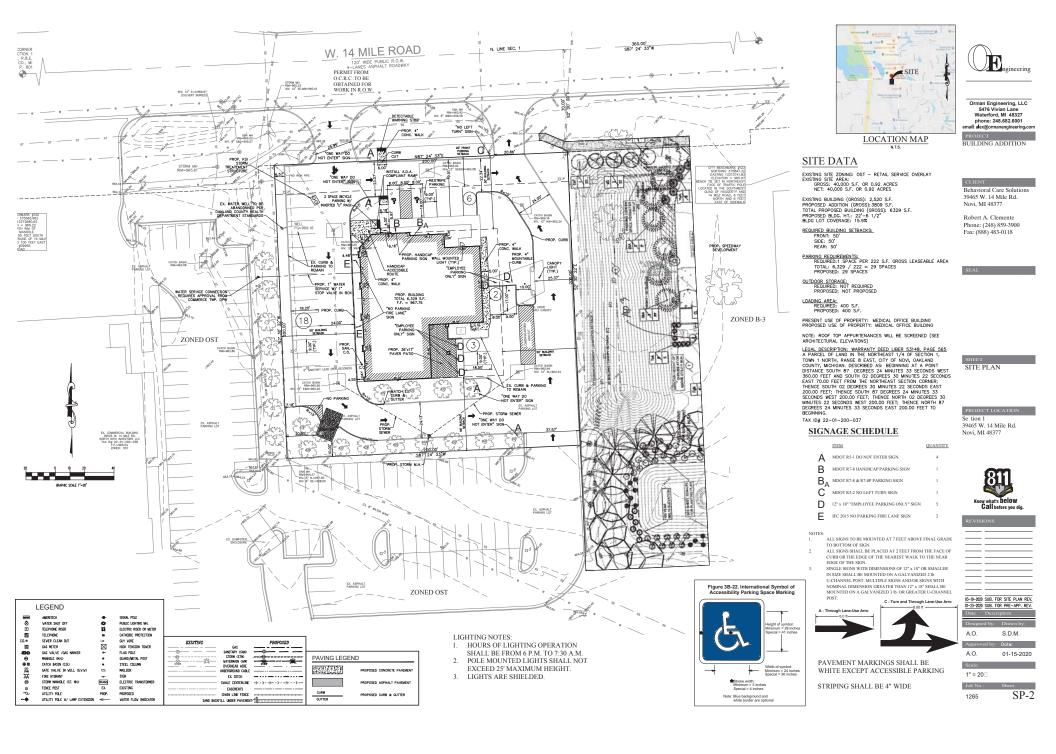


1 inch = 125 feet

MAP INTERPRETATION NOTICE

Map information depicted is not intended to replace or substitute for any official or primary source. This map was intended to meet National Map Accuracy Standards and use the most recent, accurate sources available to the people of the City of Novi. Boundary measurements and area calculations are approximate and should not be construed as survey measurements performed by a licensed Michigan Surveyor as defined in Michigan Public Act 132 of 1970 as amended. Please contact the City GIS Manager to confirm source and accuracy information related to this map.







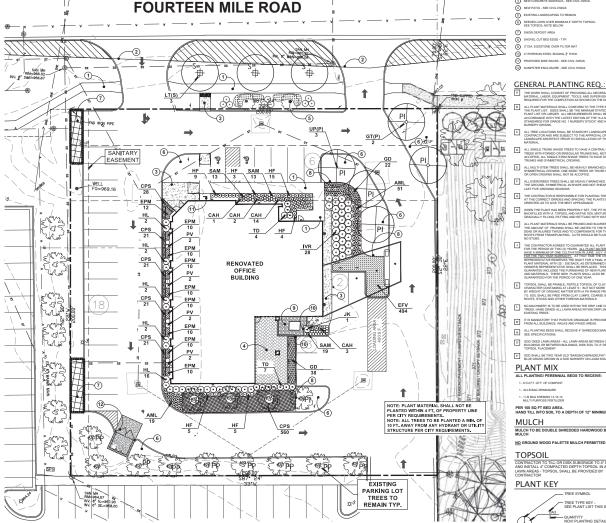
1/

NOVI SPECIFICATIONS

These requirements supersede all other planting requirements or specifications.

							V / Salaka
QUAN.	KEY	COMMON/ BOTANICAL NAME	SIZE	SPEC.	UNIT	1	OTAL
2	GT(P)	Skyline Thornless Honeylocust Gleditsia t. 'Skyline'	3" cal.	868	\$ 400.00	\$	800.00
3	UP(P)	Princeton Elm Ulmus americana Princeton'	3" Cal.	B&B	\$ 400.00	5	1,200.00
0.5	SHREDDI	ED HARD BARK MULCH (C.Y.)			\$ 35.00	\$	17.50
					TOTAL:	\$	2,490.00
PLAN	IT LIST	- Street Trees					
QUAN.	KEY	COMMON/ BOTANICAL NAME	SIZE	SPEC.	UNIT	1	OTAL
3	LT(S)	Tulip Tree Liriodendron tulipfera	3" Cal.	BAB	\$ 400.00	8	1,200.00
0.25	SHREDDI	ED HARD BARK MULCH (C.Y.)			\$ 35.00	\$	8.75
					TOTAL:	\$	1,208.75
PLAN	IT LIST	- Foundation Plants					
QUAN.	KEY	COMMON/ BOTANICAL NAME	SIZE	SPEC.	UNIT	1	OTAL
70	AML.	Low Scape Black Chokeberry	3 gal,	Cont.	\$ 50.00	\$	3,600.00
		Aronia m. Low Scape Mound					
20	CAH	Hummingbird Summersweet Clethora alnifolia Hummingbird	3 gal.	Cont.	\$ 50.00	5	1,000.00
24	HL	Little Quick Fire Hydrangea Hydrangea p. Little Quick Fire*	5 gal.	Cont.	\$ 50.00	\$	1,200.00
28	NR	Red Sprite Holly liex verticilists Red Sprite'	5 gal.	Cont.	\$ 50.00	\$	1,400.00
1	JK	Ketter Juniper J. Ketlerii'	6"Ht.	888	\$ 50.00	\$	50.00
11	TD	Dense Yew Taxus x m. Densiformis'	30" ht.	868	\$ 50.00	\$	550.00
672	CPS	Pennsylvania Sedge Carex pensylvanica	1 Gal.	Cont.	\$ 15.00	5	10,080.00
108	EPM	Pixie Meadowbrite Purple Coneflower Echinacea Pixie Meadowbrite'	1 Gal.	Cont.	\$ 15.00	\$	1,620.00
59	GD	Dily's Geranium Geranium x 'Dily's'	1 Gal.	Cont.	\$ 15,00	\$	885.00
41	HF	Francee Hosta Hosta Francee'	1 gal.	Cont.	\$ 16.00	8	615.00
٠	PV	Shenandoah Switchgrass Pannicum virgatum Shenandoah*	3 gal.	Cont.	\$ 16.00	\$	120.00
45	SAM	Autumn Moor Grass Sesimia autumnalis	1 Gal.	Cont.	\$ 15.00	8	675.00
494	EFV	Purpleleaf Wintercreeper	38 / flat	Cont.	\$ 15.00	1	195.0
36	susenn	Euonymus f. 'Coloratus'			\$ 35.00		1.260.00
246		LAWN (S.Y.) - 2.214 S.F.			\$ 35.00	ì	738.00
*46	SEFFE	Control of Care of C.			TOTAL:		23.888.0

NOTE: CONTRACTOR TO VERIFY ALL PLANT QUANTITIES ON SITE



SITE PLANTING PLAN

SCALE: 1/16" = 1'-0"

1. NO OVERHEAD UTILITIES EXIST OR ARE PROPOSED ON SITE.

2. SEE CIVIL DRAWINGS FOR SOIL MAP AND TYPES PRESENT ON SITE.

3 SEE CIVIL DRAWINGS FOR PRESERVED TREE INVENTORY

PLANTING KEY

STREET TREES

PARKING LOT INTERIOR TREES



PARKING LOT PERIMETER TREES



NOT TO BE USED AS CONSTRUCTION DRAWING







Orman Engineering, LLC 5476 Vivian Lane Waterford, MI 48327 phone: 248.682.6001 email: alex@ormanengineering.

39465 W 14 Mile Rd

Robert A. Clemente

Phone: (248) 859-3900 Fax: (888) 483-0118

SITE LANDSCAPE

PROJECT LOCATION

Novi. MI 48377

NOTE KEY: • 1 (2) 25:CLEAR VISION TRIANGLE

2" DIA. EGGSTONE OVER FILTER MAT

K TOPSOIL SHALL BE FRUBLE, FERTILE TOPSOIL OF CLAY LOAM CHARACTER CONTANING AT LEAST 5: BUT NOT MORE THAN 21 BY WEIGHT OF ORGANIC MATTER WITH A PH PARAGE FROM 6: O 7.0. SOIL SHALL BE FREE FROM CLAY LIMPS, COANSE SAND, PL ROOTS, STICKS AND OTHER FOREIGN MATERIALS.

ALL PLANTING BEDS SHALL RECEIVE 4" SHREDDED BARK MULCH.
SEE SPECIFICATIONS.

P SOD SHALL BE TWO YEAR OLD "BARONICHERIADELPHI" KENTU BLUE GRASS GROWN IN A SOD NURSERY ON LOAM SOIL.

PLANT MIX

1 - 6 CU FT, QTY, OF COMPOST

PER 100 SQ FT BED AREA. HAND TILL INTO SOIL TO A DEPTH OF 12" MINIMUM

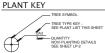
MULCH

MULCH TO BE DOUBLE SHREDDED HARDWOOD BARK MULCH

NO GROUND WOOD PALETTE MULCH PERMITTED

TOPSOIL

CONTRACTOR TO TILL OR DISK SUBGRADE TO 4" DEPTH AND INSTALL 4" COMPACTED DEPTH TOPSOIL IN ALL LAWN AREAS - TOPSOIL SHALL BE PROVIDED BY CONTRACTOR



IRRIGATION



PLANNING+SESION

143 cadycentre #79 northville, mi 48167

1/16" = 1 EO"

S.D.

03-19-2020 SUBMIT FOR SITE PLAN RVIL. 03-02-2020 RVSD PER CMNTS. 01-23-2020 SITE PLAN APPRO

S.D.

S.D.

DPD 152002

LP-1

01-10-2020

Landscape Waivers Requested:

- Contiguous Space Limit (Zoning Sec 5.5.3C.ii) Max 15 spaces Proposed 18 due to
- existing parking lot condition.

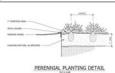
 Perimeter Parking Canopy Trees (Zoning Sec 5.5.3C.ii) Required 21 trees Proposed 8 trees due to existing conditions.

- Proposed 8 trees due to existing conditions. Adjacent to R.O.W. (Sec 5.5 B) Required Berm No berm due to existing condition and landscaping no change. Grencheth Screening (Sec 5.5.3 B.ii) 20 ft. Width Required None proposed due to existing lot conditions no change. Grencheth Screening (Sec 5.5.3 B.ii) Berm Crest & Width None proposed due to existing lot conditions no change. Grencheth Screening (Sec 5.5.3 B.ii) Ganopy Trees 4 Trees Required. 2 existing trees to remain due to existing lot conditions no change. Grencheth Screening (Sec 5.5.3 B.ii) Ganopy Trees 7 Trees Required None proposed due to existing lot conditions no change.

NOVI PLANTING DETAILS





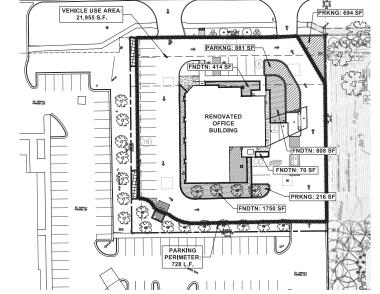












W. 14 MILE ROAD 120' WIDE PUBLIC R.O.W. 4-LANES ASPHALT ROADWAY

ORDINANCE REQUIREMENT MAP

SCALE: 1" = 30'





LANDSCAPE DATA

R.O.W. Greenhelt		PARKING LOT	
14 Mile Road Frontage:	147 In. ft.	INTERIOR PARKING LOT LANDSCAPING	
(200 in. ft 21 in. ft 32 in. ft. = 147 in. ft	L)	Total Parking Area:	21.955 s.f.
Canopy/Evergreen Trees Req.:	5 Trees	Required Landscape Area:	
(1 Tree/ 35 In. ft.)		V.U.A. x 0.075 s.f. (up to 50,000 s.f.):	1,647 s.f.
Canopy/ Evergreen Trees Prov.:	*None	(21,879 s.f. x 0.075)	
Sub-Canopy Trees Req.:	8 Trees		
(1 Tree/20 In. ft.)		Total s.f. of Landscape Area Prov.:	1,791 s.f.
Sub-Canopy Trees Prov.:	*None		
*Note: Existing parking lot directly adjace	nt to R.O.W	Parking Lot Tree Requirement:	
no space for required plantings. All exis	ting plants to	Total Trees Required (1 per 200 s.f.):	9 Trees
		Existing Trees:	4 Trees
Street Trees		Total Trees Provided:	5 Trees
Twelve Mile Road Frontage:	101 In. ft.	-	
(200 l.f. less 51 l.f + 48 l.f.)			
(1 Tree/ 35 In. ft.)		PARKING PERIMETER LANDSCAPING	
Trees Required:	3 Trees	Parking Lot Perimeter:	728 l.f.
		Canopy/Evergreen Trees Req.:	21 Trees
Total Trees Provided:	3 Trees	(1 Tree/ 35 In. ft.)	
		Trees Provided:	
BUILDING		Existing Trees:	8 Trees*
FOUNDATION PERIMETER LANDSCAPING		 Note: North perimeter is existing R.O.W.; west perimeter is utility easement; and 	
Building Perimeter:	373 l.f.	east perimeter is property line.	
Landscape Area Req.:	2,984 s.f.		
(Building Perimeter x 8.0')			

3.042 s.f.



NOT TO BE USED AS CONSTRUCTION DRAWING





Orman Engineering, LLC 5476 Vivian Lane Waterford, MI 48327 phone: 248.682.6001 email: alex@ormanengineering.

PROJECT

39465 W. 14 Mile Rd. Novi, MI 48377

Robert A. Clemente Phone: (248) 859-3900 Fax: (888) 483-0118



LANDSCAPE REQUIREMENTS/ CITY SPECS.

PROJECT LOCATION 39465 W. 14 Mile Rd. Novi, MI 48377

03-19-2020 SUBMIT FOR SITE PLAN RVM. 03-02-2020 RVSD PER CMNTS. 01-23-2020 SITE PLAN APPRO

LP-2 DPD 152002

01-10-2020

SD




HWY. #600 I, MI 48346 248.605.2030 248.605.2030 DSARCHITECTS.COM

17-40-146

DJS AS NOTED

CS-X





PLAN REVIEW CENTER REPORT

April 13, 2020

Planning Review

Behavioral Care Solutions JSP 20-05

PETITIONER

Behavioral Care Solutions

REVIEW TYPE

Preliminary Site Plan

PROPERTY CHARACTERISTICS

• Site Location: Section 1; South of Fourteen Mile and West of Haggerty Road

Site School District: Walled Lake Consolidated School District
 Site Zoning: OST Office Service Technology District
 Adjoining Zoning: West: OST Office Service Technology District

East: B-3 General Business with PRO North: Commerce Township jurisdiction South: OST Office Service Technology District

Site Use(s): Vacant

Adjoining Uses: West: Medical Office; East: Gas Station; North: Shopping Center;

South: Office

Site Size: 0.92 acres
Building Size: 6,329 sq. ft.
Plan Date: March 19, 2020

PROJECT SUMMARY

The applicant is proposing to construct a 3,809 square foot addition onto an existing 2,520 square foot former bank building, for a medical office use. Minor changes to the existing parking lot are proposed, and site access points would not be modified. Stormwater would be collected by a single collection system and detained in an existing pond. The parcel is zoned OST Office Service Technology, and professional office buildings are a permitted use. A stand-alone drive-through ATM continues to operate on the site under a lease agreement with the previous owner, however that use is arguably not an accessory use to the proposed medical office use.

RECOMMENDATION

Approval of the **Preliminary Site Plan is recommended.** The plan mostly conforms to the requirements of the Zoning Ordinance, with all deviations considered previously existing conditions with the exception of the ATM drive-through which is not shown on the plan. All reviewers currently recommend approval or conditional approval. **Planning Commission approval of the Preliminary Site Plan and Storm Water Management Plan is required.**

ORDINANCE REQUIREMENTS

This project was reviewed for conformance with the Zoning Ordinance with respect to Article 3 (Zoning Districts), Article 4 (Use Standards), Article 5 (Site Standards), and any other applicable provisions of the Zoning Ordinance. <u>Please see the attached charts for information pertaining to</u>

<u>ordinance requirements.</u> Items in **bold** below must be addressed and incorporated as part of the Final Site Plan submittal.

- 1. <u>Uses Permitted (Sec. 3.1.23.B)</u>: The applicant has indicated the drive-through ATM is proposed to continue to operate. While the ATM qualified as an accessory use to the bank and was considered a permitted use, it is now not associated with an on-site use. If the applicant intends to maintain the ATM use on the site, they shall clearly show and label the ATM on the site plan along with the drive-through requirements shown below. The Planning Commission may consider the proposed use as a part of the site plan review in order to consider the applicant's argument that the ATM is a long-standing non-conforming use of the site. At a minimum, if the applicant intends to maintain the ATM with drive-through service, the applicant shall demonstrate compliance with the requirements for the drive-through as shown below, or seek variances from the Zoning Board of Appeals.
- 2. <u>Drive-Through ATM (Sec. 5.3.11)</u>: The drive-through ATM was relocated to its current location on the outside drive aisle without formal review or receiving permits. **The site plan** does not provide dimensions or details of the drive-through lane to demonstrate compliance with the ordinance requirements:
 - A. Drive-Through lanes shall be separate from the circulation routes and lanes necessary for ingress to, egress from, the property. The drive through lane is not separate from the egress lane variance required.
 - B. Drive-through lanes and stacking spaces shall be setback from the property line a distance equivalent to the minimum parking setback (OST 20 feet parking setback). The drive-through lane is not 20 feet from the east property line variance required.
 - C. Drive-through lanes shall not utilize any space which is necessary for adequate access to parking spaces from internal maneuvering lanes. Not adjacent to parking spaces appears to comply. However, if all three stacking spaces were utilized, vehicles attempting to exit from the employee parking spaces on the east side of the building may have some trouble maneuvering around the waiting cars.
 - D. Drive-through facilities shall provide one bypass lane (minimum 18 feet) to allow unobstructed travel for vehicles to pass those waiting to be served. Plans show a 25 foot drive aisle. If the drive-through meets the minimum width of 9 feet, the bypass lane is only 16 feet wide. Variance required.
 - E. Drive-through lanes are to be a minimum of 9 feet in width. Drive-through lane must be shown on the plan. See above.
 - F. Drive-through lanes shall have a minimum centerline radius of 25 feet. **Dimensions** not provided appears to comply because it is not on a curve.
 - G. Drive-through lanes shall be striped, marked or otherwise distinctly delineated.

 Drive-through lane striping must be shown on the plan. See above.
 - H. Drive-through stacking spaces shall have a minimum length of 19 feet. **Stacking spaces with dimensions not provided**.
 - 1. Drive-through lanes of financial institutions shall have a minimum of 3 vehicle stacking spaces, inclusive of the vehicle at the window. Minimum of 3 stacking spaces must be shown on the plan, otherwise variance would be required.
- 3. <u>Bike Parking Layout (Section 5.16.6):</u> The applicant has provided the required bicycle parking with rack detail shown on sheet SP-3. The bicycle parking layout detail should be provided on the Final Site Plan submittal to verify conformance with ordinance requirements.

4. <u>Lighting (Sec. 5.7)</u>: The ratio of the average light level of the surfaces being lit to the lowest light of the surface being lit shall not exceed 4:1. The applicant's calculations show a ratio of 23:1. The applicant shall make adjustments to the lighting plan to achieve more uniform illumination levels. In addition, parking areas shall not fall below 0.2 fc.

Other Reviews

- Engineering Review: Engineering review recommends approval of the Preliminary Site Plan and Storm Water Management Plan. Additional comments to be addressed with Final Site Plan submittal.
- Landscape Review: Three landscape waivers are required. Approval of the Preliminary Site Plan is recommended, contingent on the plan being modified to address concerns detailed in the Landscape Letter. Additional comments to be addressed with Final Site Plan submittal.
- Wetland Review: A Wetland Buffer Authorization will be required. ECT recommends approval of the Preliminary Site Plan, with additional comments to be addressed with Final Site Plan submittal.
- Woodland Review: No impacts to regulated woodlands are proposed.
- <u>Traffic Review</u>: Approval of the Preliminary Site Plan is recommended. Additional comments to be addressed with Final Site Plan submittal.
- <u>Façade Review</u>: The building design is in full compliance with the Façade Ordinance. Approval is recommended.
- <u>Fire Review:</u> Conditional approval is recommended. Additional comments to be addressed with Final Site Plan submittal.

NEXT STEP: PLANNING COMMISSION MEETING

This Site Plan is scheduled to go before Planning Commission for consideration on May 6, 2020 at 7:00 p.m. Please provide via email the following by noon on April 29, 2020, if you wish to keep this schedule:

- 1. Site Plan submittal in PDF format (maximum of 10MB). NO CHANGES MADE.
- 2. A response letter addressing ALL the comments from ALL the review letters and <u>a request</u> for waivers/variances as you see fit.
- 3. A color rendering of the Site Plan (Optional to be used for Planning Commission presentation).
- 4. A sample board of building materials as requested by our Façade Consultant (Photo or PDF will suffice at this time).

ZONING BOARD OF APPEALS MEETING

If the Planning Commission approves the site plan, the applicant should then seek Zoning Board of Appeals variances for any required items. The application can be found at this <u>link.</u> Please contact Kate Oppermann at 248-347-0459 for meeting and deadline schedules.

FINAL SITE PLAN SUBMITTAL

After receiving the Preliminary Site Plan approval from the Planning Commission (and Zoning Board of Appeals variances), please submit the following for Final Site Plan review and approval:

- 1. Five copies of Final Site Plan addressing all comments from Preliminary review
- 2. Response letter addressing all comments and <u>refer to sheet numbers where the change is reflected</u>
- 3. Final Site Plan Application
- 4. Final Site Plan Checklist
- 5. Engineering Cost Estimate

- 6. Landscape Cost Estimate
- 7. Other Agency Checklist
- 8. <u>Hazardous Materials Packet</u> (Non-residential developments)
- 9. Non-Domestic User Survey (Non-residential developments)
- 10. <u>No Revision Façade Affidavit</u> (if no changes are proposed for Façade. If changes are proposed, include an additional set of plans in the submittal.)
- 11. Legal Documents as required
- 12. Drafts of any legal documents (note that off-site easements need to be executed and any on-site easements need to be submitted in draft form before stamping sets will be stamped)

ELECTRONIC STAMPING SET SUBMITTAL AND RESPONSE LETTER

After receiving Preliminary/Final Site Plan approval, plans addressing the comments in all of the staff and consultant review letters should be submitted electronically for informal review and approval prior to printing Stamping Sets. A letter from either the applicant or the applicant's representative addressing comments in this and other review letters and associated charts is to be submitted with the electronic stamping set. This letter should address all comments in ALL letters and ALL charts and refer to sheet numbers where the change is reflected.

STAMPING SET APPROVAL

Stamping sets are still required for this project. After having received all of the review comments from City staff the applicant should make the appropriate changes on the plans and submit <u>9 size</u> 24" x 36" copies with original signature and original seals on the cover sheet (subsequent pages <u>may use electronic seal with signature</u>), to the Community Development Department for final Stamping Set approval.

If required, drafts for all legal documents with a legal transmittal are to be submitted along with stamping sets.

SIGNAGE

Exterior Signage is not regulated by the Planning Division or Planning Commission. Sign permit applications that relate to construction of a new building or an addition to an existing building may submitted, reviewed, and approved as part of a site plan application. Proposed signs shall be shown on the preliminary site plan. Alternatively, an applicant may choose to submit a sign application to the Building Official for administrative review. Following preliminary site plan approval, any application to amend a sign permit or for a new or additional sign shall be submitted to the Building Official. Please contact the Ordinance Division 248.735.5678 for information regarding sign permits.

PRE-CONSTRUCTION MEETING

A Pre-Construction meeting is required for this project. Prior to the start of any work on the site, Pre-Construction (Pre-Con) meetings must be held with the applicant's contractor and the City's consulting engineer. Pre-Con meetings are generally held after Stamping Sets have been issued and prior to the start of any work on the site. There are a variety of requirements, fees and permits that must be issued before a Pre-Con can be scheduled, so it is recommended you contact Sarah Marchioni [248.347.0430 or smarchioni@cityofnovi.org] in the Community Development Department once you receive Final Site Plan approval. Any questions regarding the Pre-Con should be directed to Sarah.

CHAPTER 26.5

Chapter 26.5 of the City of Novi Code of Ordinances generally requires all projects be completed within two years of the issuance of any starting permit. Please contact Sarah Marchioni at 248-347-0430 for additional information on starting permits. The applicant should review and be aware of the requirements of Chapter 26.5 before starting construction.

If the applicant has any questions concerning the above review or the process in general, do not hesitate to contact me at 248.347.0484 or lbell@cityofnovi.org.

Lindsay Bell - Planner

Kindsmy Bell



PLANNING REVIEW CHART: Office Service Technology (OST)

Review Date: April 13, 2020

Review Type: Preliminary Site Plan

Project BEHAVIORAL CARE SOLUTIONS

Name:

Plan Date: March 19, 2020

Prepared by: Lindsay Bell, AICP, Senior Planner

E-mail: lbell@cityofnovi.org; Phone: (248) 347-0484

Bold	To be addressed with the next submittal
Italics	Notes to be noted for future submittals
Bold and Underline	Do not conform to the Ordinance requirements

Item	Required Code	Proposed	Meets Code	Comments
Zoning and Use Red	quirements			
Master Plan (adopted July 26, 2017)	Office research development and technology	Office	Yes	
Zoning (Effective January 8, 2015)	OST: Office Service and Technology	OST	Yes	
Uses Permitted (Sec 3.1.23.B & C)	Sec. 3.1.23.B Principal Uses Permitted. Sec. 3.1.23.C Special Land Uses Permitted.	Medical Office Stand-alone drive-thru ATM	No	Drive-thru ATM not an accessory use to the medical office. If proposed to remain, show the ATM clearly on the plans, with drive-through lane dimensions
Height, bulk, densit	y and area limitations (Sec	3.1.23.D)		
Frontage on a Public Street. (Sec. 5.12)	Frontage on a Public Street is required	The site has frontage and access on Fourteen Mile road	Yes	
Access To Major Thoroughfare (Sec. 5.13)	Access to Major Thoroughfare only Access to other roads only if other side of the street has multi-family or non-residential uses, or City makes a determination the property meets the requirements of this section	The site has access to Fourteen Mile Road	Yes	

Itom	Doguirod Codo	Dranged	Meets	Commonts
Item	Required Code	Proposed	Code	Comments
Minimum Zoning	Except where otherwise		NA	
Lot Size for each Unit in Ac	provided in this Ordinance, the minimum			
(Sec 3.6.2.D)	lot area and width, and			
Minimum Zoning	the maximum percent of		NA	
Lot Size for each	lot coverage shall be			
Unit: Width in Feet	determined on the basis			
(Sec 3.6.2.D)	of off-street parking, loading, greenbelt			
	screening, yard setback			
	or usable open space			
Maximum % of	(Sec 3.6.2.D)	15.9 %	Yes	
Lot Area Covered				
(By All Buildings)	46 feet or 3 stories	21'-6"	Yes	Correct the building
Building Height (Sec. 3.1.23.D &	40 feet of 3 stories	21-0	162	Correct the building height discrepancy
Sec. 3.20.1)	Additional height can			between elevation sheets
	be proposed if met with			and SP-2 Site Data
	the conditions listed in			
Building Setbacks (Section 3.20 (Sec. 3.1.23.D.)			
Front @ Fourteen			Ī	Provide proposed
Mile (North)	50 ft.	50 ft.	Yes	setback dimensions on
Rear South	50 ft.	50 ft.	Yes	all sides of the building.
Side (East)	50 ft.	63 ft.	Yes	
Side (West)	50 ft.	55 ft.	Yes	
	ec 3.1.23.D)Refer to applica	able notes in Sec 3.6.2	1	
Front @ Fourteen Mile (North)	20 ft.	0 ft.		All non-compliant parking setbacks are
Rear South	20 ft.	35 ft.	Yes	existing non-conforming
Side (East)	20 ft.	39 ft.		setbacks.
Side (West)	20 ft.	6.57 ft.		
•	ed Conditions (Sec 3.20)	T	T	
Additional Height	Properties north of Grand River Avenue:	21'-6"	NA	
(Sec 3.20.1)	Max height: 65 ft. with			
	additional setbacks of 2			
	ft. for every 1 ft. in excess			
Damile J.D. 11	of 46 ft.	Florandamental	V.s.s	
Required Parking Calculation	A floor plan indicating different uses, leasable	Floor plans are provided	Yes	
(Sec 3.20.2.B)	floor space used for			
,	calculating parking			
	should be shown on the			
Additional	Uses permitted under	Not applicable	NA	
conditions for	subsections 3.1.23.B.ii - v	τνοι αργιισανίσ	11/7	
permitted uses in	shall not be located on			
3.1.23.B.ii – v	property sharing a			
(Sec 3.20.2.C)	common boundary with			

Itom	Doguirod Codo	Dranged	Meets	Commonts
Item	Required Code	Proposed	Code	Comments
	property zoned for R-A, R-1, R-2, R-3, R-4 or MH district use unless conditions in section 3.20.2.C are met			
Outdoor storage	The outdoor storage of	Unable to determine.	Yes	Specify where note has
(Sec 3.20.2.D)	goods or materials shall	Appears to comply		been added
	be prohibited.			
	nd Dumpster Requirements		l	
Number of Parking Spaces Professional Office (Sec.5.2.12.D)	- For buildings up to 100,000 square feet, 1 space per 222 SF GLA 6,363 sf of office space Total required 29 spaces	Total proposed: 29 spaces	Yes	
Parking Space Dimensions and Maneuvering Lanes (Sec. 5.3.2)	 90° Parking: 9 ft. x 19 ft. 24 ft. two way drives 9 ft. x 17 ft. parking spaces allowed along 7 ft. wide interior sidewalks as long as detail indicates a 4" curb at these locations and along landscaping 	- 90° Parking: 9 ft. x 18.70 ft. - 24 ft. one way drives	Yes	Some drives less than 24' – existing condition
Parking stall located adjacent to a parking lot entrance(public or private) (Sec. 5.3.13)	- shall not be located closer than twenty-five (25) feet from the street right-of-way (ROW) line, street easement or sidewalk, whichever is closer	Not applicable	NA	
End Islands (Sec. 5.3.12)	 End Islands with landscaping and raised curbs are required at the end of all parking bays that abut traffic circulation aisles. The end islands shall generally be at least 8 feet wide, have an outside radius of 15 feet, and be constructed 3' shorter than the adjacent parking stall as illustrated in the Zoning Ordinance 	End islands provided	Yes	

Item	Required Code	Proposed	Meets Code	Comments
Barrier Free Spaces Barrier Free Code	For total 26 to 50 = 2 spaces including 2 van accessible	2 spaces are provided	Yes	
Barrier Free Space Dimensions Barrier Free Code	 8' wide with an 8' wide access aisle for van accessible spaces 8' wide with a 5' wide access aisle for regular accessible spaces 	Both space meet van accessible dimensions	Yes	
Barrier Free Signs Barrier Free Code	One sign for each accessible parking space.	Signs are proposed	Yes	
Minimum number of Bicycle Parking (Sec. 5.16.1)	Five (5) percent of required automobile spaces, minimum two (2) spaces For 29 Office spaces,2 bike racks are required	2 bike spaces with one rack proposed	Yes	
Bicycle Parking General requirements (Sec. 5.16.1)	 No farther than 120 ft. from the entrance being served When 4 or more spaces are required for a building with multiple entrances, the spaces shall be provided in multiple locations Spaces to be paved and the bike rack shall be inverted "U" design Shall be accessible via 6 ft. paved sidewalk 	Distance appears to be in conformance Location within 120 feet. Detail shown on SP-3	Yes	
Bicycle Parking Lot layout (Sec 5.16.5) (Sec 5.16.6)	Parking space width: 6 ft. One tier width: 10 ft. Two tier width: 16 ft. Maneuvering lane width: 4 ft. Parking space depth: 2 ft. single, 2 ½ ft. double	Not provided The proposed location appears to be smaller than the minimum requirements	No	Provide the bike parking layout plan. Indicate the sheet number where the comment is addressed (C-2 not found in plan set)
Loading Spaces Sec. 5.4.1	 Within the OS districts, loading space shall be provided in the rear yard or in the case of a double frontage lot, in the interior side yard, in the ratio of five (5) square feet per front foot of building up to a total area of three- 	A loading space is provided - 400 square feet	Yes	

Item	Required Code	Proposed	Meets Code	Comments
	hundred sixty (360) square feet per building.			
Dumpster Sec 4.19.2.F	 Located in rear yard Attached to the building or No closer than 10 ft. from building if not attached Not located in parking setback If no setback, then it cannot be any closer than 10 ft., from property line. Away from Barrier free Spaces 	Proposed in the rear yard Maintains 10 ft. setback from the property line	Yes	
Dumpster Enclosure Sec. 21-145. (c) Chapter 21 of City Code of Ordinances	 Screened from public view A wall or fence 1 ft. higher than height of refuse bin And no less than 5 ft. on three sides Posts or bumpers to protect the screening Hard surface pad. Screening Materials: Masonry, wood or evergreen shrubbery 	Provided	Yes	
Exterior lighting Sec. 5.7	Photometric plan and exterior lighting details needed at time of Final Site Plan submittal	A lighting and photometric plan is provided at this time		Refer to comments below
Roof top equipment and wall mounted utility equipment Sec. 4.19.2.E.ii	- All roof top equipment must be screened and all wall mounted utility equipment must be enclosed and integrated into the design and color of the building	Rooftop equipment is proposed	Yes	
Roof top appurtenances screening	Roof top appurtenances shall be screened in accordance with applicable facade regulations, and shall not be visible from any street, road or adjacent property.	Screening proposed	Yes	

Item	Required Code	Proposed	Meets Code	Comments
Non-Motorized Fac	ilities			
Public Sidewalk Article XI. Off- Road Non- Motorized Facilities	Fourteen Mile Road: 6 feet sidewalk	A six feet sidewalk exists along Fourteen Mile Road	Yes	
Pedestrian Connectivity	Assure safety and convenience of both vehicular and pedestrian traffic both within the site and in relation to access streets	Proposed connection from the site to public sidewalk	Yes	
Building Code and	Other Requirements			
Building Code	Building exits must be connected to sidewalk system or parking lot.	All exits appear to be connected to sidewalk	Yes	
Design and Construction Standards Manual	Land description, Sidwell number (metes and bounds for acreage parcel, lot number(s), Liber, and page for subdivisions).	Legal description for the all the parcel is provided	Yes	
General layout and dimension of proposed physical improvements	Location of all existing and proposed buildings, proposed building heights, building layouts, (floor area in square feet), location of proposed parking and parking layout, streets and drives, and indicate square footage of pavement area (indicate public or private).	Provided	Yes	
Economic Impact	 Total cost of the proposed building & site improvements Number of anticipated jobs created (during construction & after building is occupied, if known) 	Not provided	Yes	Information required as part of the response letter prior to Planning Commission meeting
Site Addressing	- The applicant should contact the Building Division for an address prior to applying for a building permit.	Not required. Existing address	Yes	


Item	Required Code	Proposed	Meets Code	Comments
Development/ Business Sign	 Signage can be reviewed as part of the site plan to identify any potential conflicts with site elements or deviations required Separate application Signs shall be installed within 60 days after the permit being issued A application should be submitted if a ZBA deviation is required 	Signage is not reviewed with this site plan.		For further information contact Ordinance Enforcement at 248-347-0438.
Project and Street naming	Some projects may need approval from the Street and Project Naming Committee.	This project does not need approval of the Project Name	NA	
Property Split	All property splits and combination must be submitted to the Assessing Department for approval.	No split or combination proposed	NA	
Lighting and Photor	metric Plan (Sec. 5.7)			
Intent (Sec. 5.7.1)	Establish appropriate minimum levels, prevent unnecessary glare, reduce spillover onto adjacent properties & reduce unnecessary transmission of light into the night sky	A lighting and photometric plan is provided at this time	Yes	
Lighting Plan (Sec. 5.7.A.i)	Site plan showing location of all existing & proposed buildings, landscaping, streets, drives, parking areas & exterior lighting fixtures	Provided	Yes	
Building Lighting (Sec. 5.7.2.A.iii)	Relevant building elevation drawings showing all fixtures, the portions of the walls to be illuminated, illuminance levels of walls and the aiming points of any remote fixtures.	Provided	Yes	
Lighting Plan (Sec.5.7.2.A.ii)	Specifications for all proposed & existing lighting fixtures Photometric data	Provided Provided	Yes Yes	
	Thotomothe data	Trovided	103	

Item	Required Code	Proposed	Meets Code	Comments
	Fixture height	Provided	Yes	
	Mounting & design	Provided	Yes	
	Glare control devices	Provided	Yes	
	Type & color rendition of lamps	LED	Yes	
	Hours of operation	Provided	Yes	
	Photometric plan illustrating all light sources that impact the subject site, including spill-over information from neighboring properties			
Maximum Height (Sec. 5.7.3.A)	Height not to exceed maximum height of zoning district (or 25 ft. where adjacent to residential districts or uses	Not adjacent to residential districts. 18' max shown	Yes	
Standard Notes (Sec. 5.7.3.B)	 Electrical service to light fixtures shall be placed underground Flashing light shall not be permitted Only necessary lighting for security purposes & limited operations shall be permitted after a site's hours of operation 	Notes provided	Yes	
Security Lighting (Sec. 5.7.3.H) Lighting for security purposes shall be directed only onto the area to be secured.	 All fixtures shall be located, shielded and aimed at the areas to be secured. Fixtures mounted on the building and designed to illuminate the facade are preferred 	Noted	Yes	
Average Light Levels (Sec.5.7.3.E)	Average light level of the surface being lit to the lowest light of the surface being lit shall not exceed 4:1	Parking area: 23:1	No	Adjust lighting levels to not exceed 4:1 ratio
Type of Lamps (Sec. 5.7.3.F)	Use of true color rendering lamps such as metal halide is preferred over high & low pressure sodium lamps	LED	Yes	
Min. Illumination	Parking areas: 0.2 min	0.1 min	No	Adjust to meet min. level

Item	Required Code	Proposed	Meets Code	Comments
(Sec. 5.7.3.k)	Loading & unloading areas: 0.4 min	0.5 min	Yes	
	Walkways: 0.2 min	0.2 min	Yes	
	Building entrances, frequent use: 1.0 min	1.3 min	Yes	
	Building entrances, infrequent use: 0.2 min	0.2 min	Yes	
Max. Illumination adjacent to Non- Residential (Sec. 5.7.3.K)	When site abuts a non- residential district, maximum illumination at the property line shall not exceed 1 foot candle	Does not exceed 1.0	Yes	
Cut off Angles (Sec. 5.7.3.L)	when adjacent to residential districts - All cut off angles of fixtures must be 90° - maximum illumination at the property line shall not exceed 0.5 foot candle	Not adjacent to residential district	Yes	

NOTES:

- 1. This table is a working summary chart and not intended to substitute for any Ordinance or City of Novi requirements or standards.
- 2. The section of the applicable ordinance or standard is indicated in parenthesis. Please refer to those sections in Article 3, 4 and 5 of the zoning ordinance for further details
- 3. Please include a written response to any points requiring clarification or for any corresponding site plan modifications to the City of Novi Planning Department with future submittals.





PLAN REVIEW CENTER REPORT

April 9, 2020

Engineering Review

Behavioral Care Solutions JSP20-0005

Applicant

BCS Realty LLC

Review Type

Preliminary Site Plan

Property Characteristics

Site Location: 39465 14 Mile Road (south side of 14 Mile Road, west of

Haggerty Road)

Site Size: 0.92 acresPlan Date: 03/19/2020

Design Engineer: Orman Engineering, LLC

Project Summary

- Addition to an existing +/-2,800 square foot commercial building to a total of 6,329 square feet, along with associated parking modifications. Site access would continue to be provided by two driveways on 14 Mile Road.
- Water service would be provided by a proposed 1-inch domestic lead from an existing 8-inch water main on the adjacent parcel to the west. An existing on-site well currently serving the building will be abandoned.
- Sanitary sewer service would continue to be provided by an existing 6-inch lead to an existing 8-inch main on the adjacent parcel to the west.
- Storm water would continue to be collected by the existing storm sewer collection system. One additional structure and associated pipes will be added to replace an existing pipe that would otherwise conflict with the building expansion. A pretreatment structure will also be added to the last existing pipe prior to offsite discharge.

Recommendation

Approval of the Preliminary Site Plan is recommended, with items to be addressed at Final Site Plan submittal.

Comments:

The Preliminary Site Plan meets the general requirements of Chapter 11 of the Code of Ordinances, the Storm Water Management Ordinance and the Engineering Design Manual with the following exceptions, which can be addressed at Final Site Plan submittal:

General

- 1. Correct the "KSI DETAILS" sheet to SP-4 to match the sheet index on cover sheet.
- 2. Provide a note on the plans that all work shall conform to the current City of Novi standards and specifications.
- 3. Only at the time of Stamping Set submittal, provide the City's standard detail sheets for storm sewer (2 sheets- rev. 02/16/2018) and paving (2 sheets-rev. 03/05/2018). These details can be found on the City's website at this location: http://cityofnovi.org/Government/City-Services/Public-Services/Engineering-Division/Engineering-Standards-and-Construction-Details.aspx
- 4. Provide a note that compacted sand backfill (MDOT sand Class II) shall be provided for all utilities within the influence of paved areas (the proposed storm sewer).
- 5. Indicate that at least 18-inch vertical clearance will be provided between the proposed domestic water lead and the existing storm sewer at their crossing.
- 6. Provide a note stating if dewatering is anticipated or encountered during construction a dewatering plan must be submitted to the Engineering Division for review.
- 7. City Engineering Division will remain in contact with the applicant regarding the ongoing Final Site Plan on the adjacent Speedway property.

Water Main

- 8. As noted on the plans, abandonment of the existing well must comply with Oakland County Health Department standards.
- 9. Noted that Applicant will provide a response from Commerce Township prior to the final acceptance of the plans by the City of Novi.

Sanitary Sewer

10. Add a detail for the cleanout to the plans.

Storm Sewer

- 11. Label storm sewer pipe lengths, materials, class, and slopes in the plan view.
- 12. Provide a schedule listing the casting type, rim elevation, diameter, and invert sizes/elevations for each proposed, adjusted, or modified storm structure on the utility plan. Round castings shall be provided on all catch basins except curb inlet structures.
- 13. A minimum cover depth of 3 feet shall be maintained over all proposed storm sewer. In situations where the minimum cover cannot be achieved, Class V

- pipe must be used with an absolute minimum cover depth of 2 feet. An explanation shall be provided where the cover depth cannot be provided.
- 14. Provide a 0.1-foot drop in the downstream invert of the proposed manhole, where a change in direction of greater than 30 degrees occurs.

Storm Water Management Plan

- 15. The Storm Water Management Plan for this development shall be designed in accordance with the Storm Water Ordinance and Chapter 5 of the Engineering Design Manual.
- 16. After review, the KSI manufactured treatment system will be allowed for this project.

Paving & Grading

- 17. Provide spot elevations at the intersection of the proposed sidewalk connection with the existing 14 Mile Road sidewalk. Also, switch the detectable warning surface from the intersection with existing sidewalk to the parking lot curb line (to match the proposed ramp on the other side of the aisle).
- 18. Verify the slopes along the ingress/egress routing to the building from the barrier-free stalls comply with Michigan Barrier-Free regulations. Show grades for top of pavement, top of walk, and existing building finish floor.
- 19. For proposed curb, clearly indicate standard (pitch-in) versus reverse (pitch-out) curb in the plan view.

Soil Erosion and Sediment Control

20. A SESC permit is required, due to the site being within 500 feet of a wetland. A full review has not been done at this time. The review checklist detailing all SESC requirements is attached to this letter. Please submit a SESC permit application under a separate cover. The application can be found on the City's website at http://cityofnovi.org/Reference/Forms-and-Permits.aspx.

The following must be submitted at the time of Final Site Plan submittal:

- 21. An itemized construction cost estimate must be submitted to the Community Development Department at the time of Final Site Plan submittal for the determination of plan review and construction inspection fees. This estimate should only include the civil site work and shall not include any costs associated with construction of the building or any demolition work. *The cost estimate must be itemized* for each utility (water, sanitary, storm sewer), onsite paving, right-of-way paving (including proposed right-of-way), grading, and the storm water basin (basin construction, control structure, pretreatment structure and restoration).
- 22. A recent title search and legal escrow funds must be submitted to the Community Development Department for review and approved by the Engineering Division and the City Attorney prior to getting executed.

The following must be addressed prior to construction:

- 23. A pre-construction meeting shall be required prior to the commencement of any site work. Please contact Sarah Marchioni in the Community Development Department to setup a meeting (248-347-0430).
- 24. A City of Novi Grading Permit will be required prior to any grading on the site. This permit will be issued at the pre-construction meeting (no application fee).
- 25. A Soil Erosion Control Permit must be obtained from the City of Novi. Contact Sarah Marchioni in the Community Development Department (248-347-0430) for forms and information.
- 26. A permit for work within the right-of-way of 14 Mile Road must be obtained from the City of Novi. The application is available from the City Engineering Division and should be filed at the time of Final Site Plan submittal. Please contact the Engineering Division at 248-347-0454 for further information.
- 27. A permit for work within the right-of-way of 14 Mile Road must be obtained from the Road Commission for Oakland County (RCOC). Please contact the RCOC (248-858-4835) directly with any questions. The applicant must forward a copy of this permit to the City. Provide a note on the plans indicating that all work within the road right-of-way will be constructed in accordance with RCOC standards.
- 28. Construction Inspection Fees will be determined once the construction cost estimate is submitted and must be paid prior to the pre-construction meeting.
- 29. A street sign financial guarantee in an amount to be determined (\$400 per traffic control sign proposed) must be posted with Community Development.

To the extent this review letter addresses items and requirements that require the approval of/or a permit from an agency or entity other than the City, this review shall not be considered an indication or statement that such approvals or permits will be issued.

Please contact Victor Boron at (248) 735-5695 with any questions.

Victor Boron Civil Engineer

cc: Lindsay Bell, Community Development

Ben Croy, PE, Engineering Kate Richardson, Engineering




CITY OF NOVI ENGINEERING DIVISION SOIL EROSION AND SEDIMENTATION CONTROL PLAN CHECKLIST

PROJ	ECT:		SESC Application #:	SE -
Conta	ct Name:		DATE COMPLETED:	
Phone	e Number:		DATE OF PLAN:	
Fax N	lumber:		STATUS:	
Develor review below, at which submit	al Requirements – Following the initial Soil Erosion and opment Department, all SESC plan revisions shall be and/or permit approval. One (1) copy of revised soil ero shall be submitted for each subsequent review until the ch point five (5) copies will be required for permit approvated to the Treasurer's Office prior to permit issuance.	submitted diresion plans, in plan has bee	rectly to the Engineering D ncluding response letter addr on given approval by the Eng nall be signed and sealed, a	epartment for further essing the comment ineering Departmen
ITEM NO.	ITEM	Provided on Plans	COMMENTS	
1.	Plan shall be at scale of not more than 1" = 200', include legal description, location, proximity to lakes, streams or wetlands, slopes, etc.			
2.	Plan shall include a soil survey or a written description of soil types of the exposed land area.			
3.	Plan shall show the limits of earth disruption.			
4.	Plan shall show tree protection fencing and location of trees to be protected.			
5.	Plan shall show all existing and proposed on-site drainage and dewatering facilities (i.e. structure details, rim elev., etc.)			
6.	Detailed sequence of construction shall be provided on plans structured similar to the following, supplemented with site specific items: 1) Install tracking mat, 2) Install temp. SESC measures, 3) Construct storm water basins and install treatment structures, if applicable, 4) Install storm sewer, with inlet protection to follow immediately, 5) Remove all temp. SESC measures once site is stabilized.			
7.	Plan must address maintenance of soil erosion and sedimentation control measures (temporary and permanent)			
8.	Provide a note stating if dewatering is anticipated or encountered during construction a dewatering plan must be submitted to the Engineering Division for review.			
9.	A grading plan shall be provided, or grade information shown on plan.			

10.	Note that it is the developer's responsibility to grade and stabilize disturbances due to the installation of public utilities.	
11.	The CSWO shall be listed on permit application.	
12.	Plan sealed by registered civil engineer with original signature.	
13.	An itemized cost estimate (Silt Fence, Inlet Filters, Topsoil/Seed/Mulch, Const. Access, etc.) shall be provided.	The SESC financial guarantee will be \$. The SESC inspection fees will be \$.
14.	Potential stockpile areas shall be shown on the plan, with note stating a ring of silt fence will be installed surrounding any stockpiled material.	
15.	Sediment basin: Provide filter on standpipe outlet structure until site is stabilized, then removed. Noted on plan and standpipe detail(s).	
16.	Provide a note on the plan stating the storm water basin will be stabilized prior to directing flow to the basin.	
17.	Pretreatment Structures: Noted to inspect weekly for sediment accumulation until site is stabilized, and will clean as required.	
18.	Attach the Oakland County standard detail sheet.	
19.	Construction mud tracking entrance: 75'x20', 6" of 1" to 3" stone, on geotextile fabric.	
20.	Silt fence: 6" anchor trench, stakes 6' on center. Prominent line type on plan, with legend.	
21.	Provide Silt Sack with overflow capability as the inlet protection, and provide detail on plans.	
22.	Catch basin inlet filters shall be provided on existing roadways along construction route for reasonable distance from site.	
23.	Street sweeping and dust control shall be noted on plan as responsibility of contractor.	
24.	Vegetation shall be established within 5 days of final grade, or whenever disturbed areas will remain unchanged for 30 days or greater. 3-4" of topsoil will be used where vegetation is required.	
25.	Vegetated buffer strips (25' wide wherever possible) shall be created or retained along the edges of all water bodies, water courses or wetlands.	
26.	Diversion berms or terracing shall be implemented where necessary.	
27.	All drainage ditches shall be stabilized with erosion control blanket and shall utilize check dams as necessary. Drainage ditches steeper than 3% shall be sodded.	

28.	Slopes steeper than 1V:6H (16%) shall be stabilized with erosion control blanket. Add this note as a general note, and also in a prominent location near any berm, etc. where a significant slope is proposed.	
29.	All culvert end sections must contain grouted riprap in accordance with ordinance specifications.	
ADDIT	IONAL COMMENTS:	
pr	ease note that installation of silt fencing or tree prote-construction meeting. When natural features exisior to installation of the fencing.	•
2.		

Reviewed By:





PLAN REVIEW CENTER REPORT

March 24, 2020

Preliminary Site Plan - Landscaping

Behavioral Care Solutions

Review TypeJob #Preliminary Landscape ReviewJSP20-0005

Property Characteristics

Site Location: 39465 West Fourteen Mile Road

Site Acreage: 0.92 acSite Zoning: OST

Adjacent Zoning: North: Commerce Twp Comm, East: B-3, South, West: OST

• Plan Date: March 19, 2020

Ordinance Considerations

This project was reviewed for conformance with Chapter 37: Woodland Protection, Zoning Article 5.5 Landscape Standards, the Landscape Design Manual and any other applicable provisions of the Zoning Ordinance. Items in **bold** below must be addressed and incorporated as part of the revised Final Site Plan submittal. Please follow guidelines of the Zoning Ordinance and Landscape Design Guidelines. This review and the accompanying Landscape Charts are summaries and are not intended to substitute for any Ordinance.

Recommendation

This project is **recommended for approval for Preliminary Site Plan**, **assuming the landscape waivers are granted by the Planning Commission**. The minor revisions noted can be addressed on Final Site Plans.

LANDSCAPE WAIVERS REQUIRED FOR PROPOSED PLAN:

- 1. Lack of greenbelt between property line and parking -supported by staff as an existing condition.
- 2. Lack of greenbelt berm and all landscaping (canopy and subcanopy trees) supported by staff as an existing condition
- 3. Deficiency in perimeter trees provided supported by staff
- 4. Parking bay is greater than 15 consecutive spaces supported by staff as an existing condition.

Ordinance Considerations

Existing and proposed overhead and underground utilities, including hydrants. (LDM 2.e.(4))

Provided

Existing Trees (Sec 37 Woodland Protection, Preliminary Site Plan checklist #17 and LDM 2.3 (2))

- 1. Provided on Sheet 1.
- 2. Please clearly indicate all existing trees to be removed on a Demolition Plan.

Adjacent to Residential - Buffer (Zoning Sec. 5.5.3.B.ii and iii)

The site is not adjacent to residential so a screening buffer is not required.

Adjacent to Public Rights-of-Way - Berm/Wall, Buffer and Street Trees (Zoning Sec. 5.5.3.B.ii, iii)

1. The site's existing conditions do not have any greenbelt between the right-of-way and

parking lot, nor any of the required berm, canopy or sub-canopy trees. There is some existing landscaping within the right-of-way which is shown as being preserved. The project does not change these existing conditions.

- 2. A landscape waiver is requested for the lack of the greenbelt, berm and landscaping. As it is an existing condition, the waiver request is supported by staff.
- 3. The 3 required street trees are proposed.

Parking Lot Landscaping (Zoning Sec. 5.5.3.C.)

- 1. The required parking lot interior space and trees are provided.
- 2. Only 8 of the required 21 perimeter trees are provided (all existing). The remaining trees can't be provided because of the lack of greenbelt on the north, no space for them along the east side of the site and a utility easement along the west side of the site. A landscape waiver is requested for this deficiency. Due to these restrictions, the waiver request is supported by staff.
- 3. A landscape waiver is also requested for the 18 space parking bay along the west side of the site. As this is an existing condition and all of the spaces are required, the waiver request is supported by staff.

Building foundation Landscaping (Zoning Sec 5.5.3.D)

Based on the building perimeter, 2,984 SF of landscape area is required and 3,042 SF is provided.

Plant List (LDM 2.h. and t.,4)

- 1. Provided
- 2. 8 of 16 species used (50%) are native to Michigan.
- 3. The diversity of trees provided is acceptable per the Tree Diversity standard.

Planting Notations and Details (LDM)

- 1. Provided
- 2. Please add standard costs for the plants and mulch used in the project and a total cost of the landscape materials (\$400/deciduous canopy tree, \$250/ornamental tree, \$50/shrub and \$35/cyd for mulch).

Storm Basin Landscape (Zoning Sec 5.5.3.E.iv and LDM 3)

No storm water detention basis exists or is proposed on the site so no detention basin landscaping is required.

<u>Irrigation (LDM 1.a.(1)(e) and 2.s)</u>

- 1. The proposed landscaping must be provided with sufficient water to become established and survive over the long term.
- 2. <u>Please provide an irrigation plan or note how this will be accomplished if an irrigation plan is not provided on Final Site Plans. An actual irrigation plan could be provided in the electronic stamping set if desired.</u>

If the applicant has any questions concerning the above review or the process in general, do not hesitate to contact me at 248.735.5621 or rmeader rmeader@cityofnovi.org.

Meady

LANDSCAPE REVIEW SUMMARY CHART - PRELIMINARY SITE PLAN

Review Date: March 24, 2020

Project Name: JSP20 – 0005: BEHAVIORAL CARE SOLUTIONS

Plan Date: March 19, 2020

Prepared by: Rick Meader, Landscape Architect E-mail: rmeader@cityofnovi.org;

Phone: (248) 735-5621

Items in **Bold** need to be addressed by the applicant before approval of the Preliminary Site Plan. <u>Underlined</u> items need to be addressed for Final Site Plan.

LANDSCAPE WAIVERS REQUIRED FOR PROPOSED PLAN:

- 1. Lack of greenbelt between property line and parking -supported by staff as an existing condition.
- 2. Lack of greenbelt berm and all landscaping (canopy and subcanopy trees) supported by staff as an existing condition
- 3. Deficiency in perimeter trees provided supported by staff
- 4. Parking bay is greater than 15 consecutive spaces supported by staff as an existing condition.

Item	Required	Proposed	Meets Code	Comments
Landscape Plan Requir	ements (LDM (2)			
Landscape Plan (Zoning Sec 5.5.2, LDM 2.e.)	 New commercial or residential developments Addition to existing building greater than 25% increase in overall footage or 400 SF whichever is less. 1"=20' minimum with proper North. Variations from this scale can be approved by LA Consistent with plans throughout set 	Scale: 1/16"=1 ft	Yes	
Project Information (LDM 2.d.)	Name and Address	Yes	Yes	
Owner/Developer Contact Information (LDM 2.a.)	Name, address and telephone number of the owner and developer or association	Yes	Yes	
Landscape Architect contact information (LDM 2.b.)	Name, Address and telephone number of RLA/PLA/LLA who created the plan	Yes	Yes	
Sealed by LA. (LDM 2.g.)	Requires original signature on stamping sets	Yes	Yes	Live signature required for stamping sets
Miss Dig Note (800) 482-7171	Show on all plan sheets	Yes	Yes	

Item	Required	Proposed	Meets Code	Comments	
(LDM.3.a.(8))					
Zoning (LDM 2.f.)	Include all adjacent zoning	Shown on SP-2 Parcel: OST North: Commerce Twp Commercial East: B-3 South, West: OST	Yes		
Survey information (LDM 2.c.)	Legal description or boundary line surveyExisting topography	Sheet 1.0	Yes		
Existing plant material Existing woodlands or wetlands (LDM 2.e.(2))	 Show location type and size. Label to be saved or removed. Plan shall state if none exists. 	Existing trees shown on Topographic Survey and on Landscape Plan	Yes	 Please provide a Demolition Plan and indicate all trees to be removed on it. Show protective tree fencing around trees to remain on Grading Plan and/or Demolition Plan. 	
Soil types (LDM.2.r.)	 As determined by Soils survey of Oakland county Show types, boundaries 	On Sheet SP-3	Yes		
Existing and proposed improvements (LDM 2.e.(4))	Existing and proposed buildings, easements, parking spaces, vehicular use areas, and R.O.W	Yes	Yes		
Existing and proposed utilities (LDM 2.e.(4))	Overhead and underground utilities, including hydrants	 Overhead lines to remain near west property line Sanitary, water and storm shown. 	Yes		
Proposed grading. 2' contour minimum (LDM 2.e.(1))	Provide proposed contours at 2' interval	None indicated	TBD	Please shown any proposed grading contours or spot elevations on plan.	
Snow deposit (LDM.2.q.)	Show snow deposit areas on plan	Yes	Yes		
LANDSCAPING REQUIREMENTS					
Parking Area Landscape Requirements LDM 1.c. & Calculations (LDM 2.o.)					
General requirements (LDM 1.c)	Clear sight distance within parking islandsNo evergreen trees	No vegetation within the parking lot will block views	Yes		
Name, type and number of ground cover (LDM 1.c.(5))	As proposed on planting islands	Yes	Yes	Seed is indicated on islands.	
General (Zoning Sec 5.5.3.C.ii)					

Item	Required	Proposed	Meets Code	Comments
Parking lot Islands (a, b. i)	 A minimum of 200 SF to qualify A minimum of 200sf unpaved area per tree planted in an island 6" curbs Islands minimum width 10' BOC to BOC 	Yes	Yes	Please consider adding some sort of low decorative landscaping other than lawn in northwest corner island where a tree can't be planted due to the storm line (not required)
Curbs and Parking stall reduction (c)	Parking stall can be reduced to 17' and the curb to 4" adjacent to a sidewalk of minimum 7 ft.	Yes	Yes	
Contiguous space limit (i)	Maximum of 15 contiguous spaces	19 is maximum bay length	No	A landscape waiver is requested to leave the existing condition in place. It is supported by staff.
Plantings around Fire Hydrant (d)	No plantings with matured height greater than 12' within 10 ft. of fire hydrants	No plantings are near the hydrant at the northwest corner of the site.	Yes	If there is a Fire Department Connection on the building, please make sure that all plantings below or in front of it will not attain a height of more than 12".
Landscaped area (g)	Areas not dedicated to parking use or driveways exceeding 100 sq. ft. shall be landscaped	Yes	Yes	
Clear Zones (LDM 2.3.(5))	25 ft corner clearance required. Refer to Zoning Section 5.5.9	Road Commission for Oakland County clear vision zone is provided on LP-1.	Yes	If the RCOC does not allow any or all of the proposed street trees, they do not need to be planted but a copy of their direction must be provided to the City.
	DS-2, OSC, OST, B-1, B-2, B-3 district (<i>Zoning Sec 5.5.3.C.</i>		C-1, RC, Sp	pecial Land Use or non-
A = Total square footage of vehicular use areas up to 50,000sf x 7.5%	• A = x sf * 7.5 % = A sf • 21,879 * 7.5% = 1641 sf	1791sf	Yes	
B = Total square footage of additional paved vehicular use areas (not including A or B) over 50,000 SF) x 1 %	 B = x sf * 1% = B sf (xxx - 50000) * 1% = xxx sf I -2 (Zoning Sec 5.5.3.C.iii) 	NA		

Item	Required	Proposed	Meets Code	Comments
A. = Total square footage of vehicular use area up to 50,000 sf x 5%	A = x sf * 5% = A sf	NA		
B = Total square footage of additional paved vehicular use areas over 50,000 SF x 0.5%	B = 0.5% x 0 sf = B SF	NA		
All Categories				
C = A+B Total square footage of landscaped islands	C=1641 + 0 = 1641 SF	1791 sf	Yes	
D = C/200 Number of canopy trees required	D=1641/200 = 8 Trees	4 existing trees + 5 new trees	Yes	
Perimeter Canopy Trees	 1 Canopy tree per 35 If 732/35 = 21 trees 	8 existing trees	No	 A landscape waiver is requested for this deficiency. As it is an existing lot that is not changing and there is insufficient room for the missing trees due to a lack of space on the east and north, and a utility easement on the west, this waiver request is supported by staff.
Access way perimeter	1 canopy tree per 35 lf on each side of road, less widths of access drives.	NA		
Parking land banked	NA	No		

Berms, Walls and ROW Planting Requirements

Berms

- All berms shall have a maximum slope of 33%. Gradual slopes are encouraged. Show 1ft. contours
- Berm should be located on lot line except in conflict with utilities.
- Berms should be constructed with 6" of top soil.

Residential Adjacent to Non-residential (Sec 5.5.3.A) & (LDM 1.a)

Berm requirements (Zoning Sec 5.5.A)	The site is not adjacent to residential so no screening berm is required.	None	Yes	
Planting requirements (LDM 1.a.)	LDM Novi Street Tree List	NA		

Item	Required	Proposed	Meets Code	Comments
Adjacent to Public Righ	its-of-Way (Sec 5.5.B) and ((LDM 1.b)		
Berm requirements (Zoning Sec 5.5.3.A.(5))	An undulating berm a minimum of 3 feet high with a 3 foot wide crest is required across the entire frontage	None	No	 A landscape waiver is required for this deficiency. As it is an existing lot that is not changing and there is insufficient room for the missing berm, this waiver request is supported by staff.
Cross-Section of Berms	(LDM 2.j)			
Slope, height and width	 Label contour lines Maximum 33% Min. 3 feet flat horizontal area Minimum 3 feet high Constructed of loam with 6' top layer of topsoil. 	None		
Type of Ground Cover		NA		
Setbacks from Utilities	Overhead utility lines and 15 ft. setback from edge of utility or 20 ft. setback from closest pole	NA		
Walls (LDM 2.k & Zoning	sec 5.5.3.vi)			
Material, height and type of construction footing	Freestanding walls should have brick or stone exterior with masonry or concrete interior	No walls are proposed		
Walls greater than 3 ⅓ ft. should be designed and sealed by an Engineer				
ROW Landscape Scree	ning Requirements (Sec 5.5.	.3.B. ii)		
Greenbelt width (2)(3) (5)	Parking: 20 ft.No Pkg: 25 ft	0 ft	No	A landscape waiver is required for the lack of greenbelt. As it is an existing condition not being made worse, the waiver is supported by staff.
Min. berm crest width	Parking: 3 ft.No Pkg: 2 ft	None	No	A landscape waiver is required for the lack of greenbelt berm. As it is an existing condition

Item	Required	Proposed	Meets Code	Comments
				not being made worse, the waiver is supported by staff.
Minimum berm height (9)	Parking: 3 ft.No Pkg: 3 ft	None	No	See above
3' wall	(4)(7)	None		
Canopy deciduous or large evergreen trees Notes (1) (10)	 Parking: 1 tree per 35 lf 147/35 = 4 trees No Pkg: 1 per 60 ft xxx/60 = x trees 	 0 trees Existing landscaping within the right- of-way is shown as being maintained. 	No	A landscape waiver is required for the lack of greenbelt trees. As it is an existing condition not being made worse, the waiver is supported by staff.
Sub-canopy deciduous trees Notes (2)(10)	 Parking: 1 tree per 20 lf 147/20 = 7 trees No Pkg: 1 per 40 ft xxx/40 = x trees 	0 trees	No	A landscape waiver is required for the lack of greenbelt sub-canopy trees. As it is an existing condition not being made worse, the waiver is supported by staff.
Canopy deciduous trees in area between sidewalk and curb (Novi Street Tree List)	 Parking & No Parking: 1 tree per 35 lf 101/35 = 3 trees 	3 trees	Yes	If the RCOC does not allow some or all of the Road street trees, the disallowed trees do not need to be planted, but documentation of that ruling must be provided.
Screening of outdoor storage, loading/unloading (Zoning Sec. 3.14, 3.15, 4.55, 4.56, 5.5)		The loading zone will be screened by the large berm on the property to the east, and by the parking lot perimeter trees to the south.	Yes	
Transformers/Utility boxes (LDM 1.e from 1 through 5)	 A minimum of 2ft. separation between box and the plants Ground cover below 4" is allowed up to pad. No plant materials within 8 ft. from the doors 	 A wall will screen the west and south sides of the transformer. It is unclear whether the screening on the east side is sufficient. 	TBD	Please ensure that all screening is at least the height of the transformer.
Building Foundation Lar	ndscape Requirements (Sec	c 5.5.3.D)		
Interior site landscaping SF	 Equals to entire perimeter of the building x 8 with a minimum width of 4 ft. A: 373 lf x 8ft = 2984 SF 	A: 3042 sf	Yes	


Item	Required	Proposed	Meets Code	Comments
Zoning Sec 5.5.3.D.ii. All items from (b) to (e)	If visible from public street a minimum of 60% of the exterior building perimeter should be covered in green space	It appears that over 60% of the building frontage facing 14 Mile Road will be landscaped.	Yes	
Detention/Retention Ba	sin Requirements (Sec. 5.5.	3.E.iv)		
Planting requirements (Sec. 5.5.3.E.iv)	 Clusters of large native shrubs shall cover 70- 75% of the basin rim area 10" to 14" tall grass along sides of basin Refer to wetland for basin mix 	There is no aboveground detention on the site, or proposed.	Yes	If any above-ground detention is proposed, please landscape it per the ordinance.
Phragmites Control (Sec 5.5.6.C)	 Any and all populations of Phragmites australis on site shall be included on tree survey. Treat populations per MDEQ guidelines and requirements to eradicate the weed from the site. 	It doesn't appear that Phragmites would exist on the site, but a note stating that there is not any is not provided.	TBD	 Please survey the site for any populations of <i>Phragmites</i> australis and submit plans for its removal. If none is found, please indicate that on the survey or landscape plan
LANDSCAPING NOTES,	DETAILS AND GENERAL REQU	JIREMENTS		
Landscape Notes - Utili	ze City of Novi Standard No	otes		
Installation date (LDM 2.1. & Zoning Sec 5.5.5.B)	Provide intended date	Between Apr 15 and Nov 15.	Yes	
Maintenance & Statement of intent (LDM 2.m & Zoning Sec 5.5.6)	 Include statement of intent to install and guarantee all materials for 2 years. Include a minimum one cultivation in June, July and August for the 2-year warranty period. 	Yes	Yes	
Plant source (LDM 2.n & LDM 3.a.(2))	Shall be northern nursery grown, No.1 grade.	Yes	Yes	
Irrigation plan (LDM 2.s.)	A fully automatic irrigation system or alternate method of providing sufficient water for plant establishment and survival is required on Final Site Plans.	No	No	Please add irrigation plan or information as to how plants will be watered sufficiently for establishment and long- term survival. If xeriscaping is used, please provide

Item	Required	Proposed	Meets Code	Comments
				information about plantings included.
Other information (LDM 2.u)	Required by Planning Commission	NA		
Establishment period (Zoning Sec 5.5.6.B)	2 yr. Guarantee	Yes	Yes	
Approval of substitutions. (Zoning Sec 5.5.5.E)	City must approve any substitutions in writing prior to installation.	Yes	Yes	
Plant List (LDM 2.h.) - In	clude all cost estimates			
Quantities and sizes		Yes	Yes	
Root type		Yes	Yes	
Botanical and common names	Refer to LDM suggested plant list	 8 of 16 species (50%) are native to Michigan. The diversity of the trees provided is satisfactory. 	Yes	
Type and amount of lawn		Seed	Yes	Please add areas of each in cost table.
Cost estimate (LDM 2.t)	For all new plantings, mulch and sod as listed on the plan	No	No	Please add to final site plan.
Planting Details/Info (LE	OM 2.i) - Utilize City of Novi	Standard Details		
Canopy Deciduous Tree		Yes	Yes	
Evergreen Tree		Yes	Yes	
Multi-stem Tree		Yes	Yes	
Shrub	Refer to LDM for detail drawings	Yes	Yes	
Perennial/ Ground Cover	a drawings	Yes	Yes	
Tree stakes and guys. (Wood stakes, fabric guys)		Yes	Yes	
Tree protection fencing	Located at Critical Root Zone (1' outside of dripline)	Yes	Yes	
Other Plant Material Re			T	
General Conditions (LDM 3.a)	Plant materials shall not be planted within 4 ft. of property line	Yes	Yes	
Plant Materials & Existing Plant Material (LDM 3.b)	Clearly show trees to be removed and trees to be saved.	Please show the trees to be removed on the Demolition Plan.	Yes	
Landscape tree credit (LDM3.b.(d))	Substitutions to landscape standards for	None		

Item	Required	Proposed	Meets Code	Comments
	preserved canopy trees outside woodlands/ wetlands should be approved by LA.			
Plant Sizes for ROW, Woodland replacement and others (LDM 3.c)	2.5" canopy trees 6' evergreen trees	Yes	Yes	
Plant size credit (LDM3.c.(2))	NA	No		
Prohibited Plants (LDM 3.d)	No plants on City Invasive Species List	No prohibited plants are proposed	Yes	
Recommended trees for planting under overhead utilities (LDM 3.e)	Label the distance from the overhead utilities	No trees are proposed near utility lines	Yes	
Collected or Transplanted trees (LDM 3.f)		None		
Nonliving Durable Material: Mulch (LDM 4)	 Trees shall be mulched to 3" depth and shrubs, groundcovers to 2" depth Specify natural color, finely shredded hardwood bark mulch. Include in cost estimate. Refer to section for additional information 	Yes	Yes	

NOTES:

- 1. This table is a working summary chart and not intended to substitute for any Ordinance or City of Novi requirements or standards.
- 2. The section of the applicable ordinance or standard is indicated in parenthesis. For the landscape requirements, please see the Zoning Ordinance landscape section 5.5 and the Landscape Design Manual for the appropriate items under the applicable zoning classification.
- 3. Please include a written response to any points requiring clarification or for any corresponding site plan modifications to the City of Novi Planning Department with future submittals.





To: Barbara McBeth, AICP City of Novi 45175 10 Mile Road Novi, Michigan 48375

CC:

Lindsay Bell, Kate Richardson, Madeleine Kopko, Victor Boron

AECOM 27777 Franklin Road Southfield MI, 48034 USA aecom.com

Project name:

JSP20-05 – Behavioral Care Solutions Preliminary Site Plan Traffic Review

From: AECOM

Date: April 9, 2020

Memo

Subject: JSP20-05 - Behavioral Care Solutions Preliminary Site Plan Traffic Review

The preliminary site plan was reviewed to the level of detail provided and AECOM recommends **approval** for the applicant to move forward with the condition that the comments provided below are adequately addressed to the satisfaction of the City.

GENERAL COMMENTS

- 1. The applicant, BCS Realty, LLC is proposing an addition to an existing building. The total building size, including the addition is proposed to be 6,329 SF.
- 2. The development is located on the south side of 14 Mile Road, west of Haggerty Road. The segment of 14 Mile Road is under the jurisdiction of Oakland County.
- 3. The site is currently zone OST (Office Service Technology) and no zoning changes are proposed.
- 4. There are no traffic-related waivers/variances required at this time.

TRAFFIC IMPACTS

1. AECOM performed an initial trip generation estimate based on the ITE Trip Generation Manual, 10th Edition, as follows:

ITE Code: 720 Medical-Dental Office Building Development-specific Quantity: 6,329 SF

Zoning Change: None

Trip Generation Summary							
	Estimated Peak- Direction Trips City of Novi Threshold Threshold?						
AM Peak-Hour Trips	19	15	100	No			
PM Peak-Hour Trips	23	17	100	No			

Daily (One- Directional) Trips	156	N/A	750	No
-----------------------------------	-----	-----	-----	----

2. The trip generation values do not exceed the City's thresholds. AECOM recommends performing the following traffic impact study in accordance with the City's requirements.

Trip Impact Study Recommendation				
Type of Study: Justification				
None -				

EXTERNAL SITE ACCESS AND OPERATIONS

The following comments relate to the external interface between the proposed development and the surrounding roadway(s).

1. The applicant is not proposing any changes to the two (2) existing external access points.

INTERNAL SITE OPERATIONS

The following comments relate to the on-site design and traffic flow operations.

- 1. The applicant is proposing varying aisle widths, from 19.51' to 25.37'. The wider than standard areas are due to existing infrastructure and so are acceptable. The narrower than standard areas are all one way operations and are also acceptable.
- 2. The applicant has indicated a trash receptacle. The positioning conflicts with vehicle movement while in use, due to the one-way circulation. The applicant should either ensure the operations of trash removal do not occur during business hours or relocate the trash receptacle.
- 3. The applicant has indicated a loading zone and provided truck turning movements to confirm accessibility.
- 4. The applicant has indicated they intend to maintain the currently existing drive-through ATM. Low usage is reported by the applicant (approximately five (5) vehicles in two (2) hours) and the parking spaces near the ATM are to be reserved for employee use.
- 5. Parking Facilities
 - a. The applicant should refer to the Planning Review letter for information related to parking space requirements within and around the site.
 - b. The applicant is removing one parking space from the existing row of 19 spaces along the west side of the site, for a total of 18.
 - c. The applicant has indicated 6" proposed curb heights.
 - d. The applicant is proposing two (2) accessible spaces.
 - i. The applicant has indicated the locations of sidewalk ramps near the accessible parking spaces.
 - ii. The applicant has indicated which space is van accessible.
 - e. The applicant has indicated two (2) proposed bicycle parking spaces.
 - i. The applicant should indicate layout of bicycle parking in future submittals. Refer to Section 5.16 of the City's Zoning Ordinance for City requirements.
 - 1. The height of the bike rack meets the requirement of 36".
 - 2. Note that a six foot accessible route is required from the adjacent street to the bicycle parking facilities.
- 6. Sidewalk Requirements
 - a. The applicant has indicated a proposed sidewalk connection to the site from the existing sidewalk along 14 Mile Road. A proposed sidewalk ramp should be included at this connection to meet the proposed ramp on the other side of the aisle.

- i. The applicant has included the latest Michigan Department of Transportation (MDOT) sidewalk ramp detail for type R but should include any other information from the detail that is applicable.
- b. The applicant should include all proposed sidewalk width dimensions in future submittals.

SIGNING AND STRIPING

- 1. All on-site signing and pavement markings shall be in compliance with the Michigan Manual on Uniform Traffic Control Devices (MMUTCD).
 - a. The applicant has indicated proposed signs on the site plans with a signing quantities table. The table should include additional details (proposed size) in future submittals.
 - b. The applicant should indicate any existing signs that are to be removed.
- 2. The applicant should indicate all of the proposed signing on site and provide notes and details related to the proposed signing.
 - a. Traffic control signs shall use the FHWA Standard Alphabet series.
 - b. Traffic control signs shall have High Intensity Prismatic (HIP) sheeting to meet FHWA retroreflectivity requirements.
- 3. The applicant has included the following notes.
 - a. Single signs with nominal dimensions of 12" x 18" or smaller in size shall be mounted on a galvanized 2 lb.
 U-channel post. Multiple signs and/or signs with nominal dimension greater than 12" x 18" shall be mounted on a galvanized 3 lb. or greater U-channel post as dictated by the weight of the proposed signs.
 - b. The applicant should indicate a bottom height of 7' from final grade for all signs installed.
 - c. The applicant should indicate that all signing shall be placed 2' from the face of the curb or edge of the nearest sidewalk to the near edge of the sign.
- 4. The applicant should include details for the proposed color of the pavement markings. The applicant has indicated striping shall be 4" wide.
 - a. The standard parking spaces shall be striped with white stripes.
 - b. The accessible parking spaces and associated aisle should be striped with blue stripes.
 - c. Where a standard space is adjacent to an accessible space, abutting blue and white stripes shall be installed.
- 5. The applicant has provided a detail for the proposed international symbol for accessibility pavement markings that may be placed in the accessible parking space. The symbol shall be white or white with a blue background and white border with rounded corners.

Should the City or applicant have questions regarding this review, they should contact AECOM for further clarification.

Sincerely,


AECOM

Patricia Thompson, EIT

Patricia a Thompson

Traffic Engineer

Paula K. Jahnson Paula K. Johnson, PE Senior Traffic Engineer







April 7, 2020

City of Novi Planning Department 45175 W. 10 Mile Rd. Novi, MI 48375-3024 Façade Review Status Summary:

Approved, Full Compliance

Attn: Ms. Barb McBeth – Director of Community Development

Re: FACADE ORDINANCE – Preliminary Site Plan Review

Behavioral Care Solutions, JSP20-05 Façade Region: 1, Zoning District: OST

Dear Ms. McBeth:

The following is the Facade Review for Final Site Plan for the above referenced project based on the drawings prepared by D.S INC Architects Inc., dated 3/19/20. The percentages of materials proposed for each façade are as shown in the tables below. Materials in non-compliance, if any, are highlighted in bold. A color sample board as required by Section 5.15.4.D of the Facade Ordinance was not provided at the time of this review.

	North (Front)	East	West	South	Ordinance Maximum (Minimum)
Brick	54%	63%	48%	78%	100% (30%)
Split Facde CMU	6%	4%	9%	5%	10%
EIFS	22%	14%	24%	1%	25%
Limestone	7%	0%	5%	0%	50%
Standing Seam	1%	1%	1%	1%	25%
Flat Metal Panels (RTU Screens and Canopies)	10%	18%	13%	15%	50%

This project consists of the renovation of an existing structure with an addition. Virtually all existing façade materials are proposed to be replaced as part of the renovation Therefore, this application has been treated as a new building with respect to the Façade Ordinance. As shown above, all materials are in full compliance with the Façade Ordinance.

Notes to the Applicant:

1. Façade Inspections – The Façade Ordinance requires inspection(s) for all projects. Materials displayed on the approved sample board will be compared to materials delivered to the site. It is the applicant's responsibility to request the inspection of each façade material at the appropriate time. Inspections may be requested using the Novi Building Department's Online Inspection Portal with the following link. Please click on "Click here to Request an Inspection" under "Contractors", then click "Façade".

http://www.cityofnovi.org/Services/CommDev/OnlineInspectionPortal.asp.


- 2. Dumpster Enclosure The dumpster enclosure indicated on Sheet SP-3 is proposed to be constructed of brick to match the building, and is full compliance with the Façade Ordinance.
- 3. The proposed and existing roof screens should substantially match with respect to color and metal panel profile.
- 4. A sample board as required by Section 5.15.4.D should be provided not less than 5 days before the Planning Commission meeting.

If you have any questions regarding this project please do not hesitate to call.

Sincerely,

DRN & Architects PC

Douglas R. Necci, AIA





CITY COUNCIL

Mayor Bob Gatt

Mayor Pro Tem Dave Staudt

Andrew Mutch

Laura Marie Casey

Kelly Breen

Hugh Crawford

Justin Fischer

City Manager Peter E. Auger

Director of Public Safety Chief of Police

David E. Molloy

Fire ChiefJeffery R. Johnson

Assistant Chief of Police Erick W. Zinser

Assistant Chief of Police

Scott R. Baetens

Assistant Fire Chief John B. Martin April 2, 2020

TO: Barbara McBeth- City Planner Lindsay Bell-Plan Review Center Madeleine Kopko-Planning Assistant

RE: Behavioral Care Solutions

PSP#20-0023 PSP#20-0006

Project Description:

Add a 6373 sq. ft. to an existing building off of Fourteen Mile west of Haggerty.

Comments:

Meets fire department standards


Recommendation:

APPROVED

Sincerely,

Kevin S. Pierce-Fire Marshal City of Novi – Fire Dept.

cc: file





April 20, 2020

Ms. Lindsay Bell, Planner **City of Novi Planning Department** 45175 W. Ten Mile Road Novi, Michigan 48375

Re: JSP20-0005 Behavioral Care Solutions – Landscape

Dear Ms. Bell:

We have received the Preliminary Site Plan Review for the Behavioral Care Solutions addition & renovations per the review packet dated April 13, 2020. Our responses to the Landscape Plan review comments are listed below:

LANDSCAPE ITEMS:

A. Landscape Waivers

- 1. Noted.
- 2. Noted.
- 3. Noted.
- 4. Noted.

B. Existing & Proposed Utilities

1. Noted.

C. Existing Trees

- 1. Noted.
- 2. Trees to be removed to be indicted on Demolition Plan for Final Site Plan Approval.

D. Residential Buffer

1. Noted.

E. Adjacent. To Public R.O.W.

- 1. Noted.
- 2. Noted.
- 3. Noted.

F. Parking Lot

- 1. Noted.
- 2. Noted.
- 3. Noted.

G. **Building Foundation**

1. Noted.

H. Plant List

- 1. Noted.
- 2. Noted.
- 3. Noted.

G. Planting Notations & Details

- 1. Noted.
- 2. All standard unit costs and totals provided in Plant List.

H. Storm Basin

1. Noted.

I. Proposed Grading

- 1. Noted.
- J. Fire Hydrants
 - 1. Noted.
- K. Clear Zones
 - 1. Noted.
- L. <u>Transformer</u>
 - 1. Noted.

M. Phragmites Control

1. Noted.

If you have any questions, please feel free to contact me at your convenience.

Sincerely,

Steve Deak, LLA, LEED AP

Deak Planning + Design, LLC

RESPONSE LETTER

- 1. <u>Uses Permitted (Sec. 3.1.23.B)</u>: The applicant has indicated the drive-through ATM is proposed to continue to operate. While the ATM qualified as an accessory use to the bank and was considered a permitted use, it is now not associated with an on-site use. If the applicant intends to maintain the ATM use on the site, they shall clearly show and label the ATM on the site plan along with the drive-through requirements shown below. The Planning Commission may consider the proposed use as a part of the site plan review in order to consider the applicant's argument that the ATM is a long-standing non-conforming use of the site. At a minimum, if the applicant intends to maintain the ATM with drive-through service, the applicant shall demonstrate compliance with the requirements for the drive-through as shown below, or seek variances from the Zoning Board of Appeals. The applicant will seek variances from the Zoning Board of Appeals.
- 2. <u>Drive-Through ATM (Sec. 5.3.11)</u>: The drive-through ATM was relocated to its current location on the outside drive aisle without formal review or receiving permits. **The site plan** does not provide dimensions or details of the drive-through lane to demonstrate compliance with the ordinance requirements:
 - A. Drive-Through lanes shall be separate from the circulation routes and lanes necessary for ingress to, egress from, the property. The drive through lane is not separate from the egress lane variance required. So noted
 - **B.** Drive-through lanes and stacking spaces shall be setback from the property line a distance equivalent to the minimum parking setback (OST 20 feet parking setback). The drive-through lane is not 20 feet from the east property line variance required. So noted
 - C. Drive-through lanes shall not utilize any space which is necessary for adequate access to parking spaces from internal maneuvering lanes. Not adjacent to parking spaces appears to comply. However, if all three stacking spaces were utilized, vehicles attempting to exit from the employee parking spaces on the east side of the building may have some trouble maneuvering around the waiting cars. Based on long-standing monitoring of the ATM traffic, no more than five cars in the two hours was observed.
 - D. Drive-through facilities shall provide one bypass lane (minimum 18 feet) to allow unobstructed travel for vehicles to pass those waiting to be served. Plans show a 25 foot drive aisle. If the drive-through meets the minimum width of 9 feet, the bypass lane is only 16 feet wide. Variance required. So noted
 - E. Drive-through lanes are to be a minimum of 9 feet in width. Drive-through lane must be shown on the plan. See above. So noted
 - F. Drive-through lanes shall have a minimum centerline radius of 25 feet. Dimensions not provided appears to comply because it is not on a curve. So noted
 - G. Drive-through lanes shall be striped, marked or otherwise distinctly delineated.

 Drive-through lane striping must be shown on the plan. See above. So noted
 - **H.** Drive-through stacking spaces shall have a minimum length of 19 feet. **Stacking spaces with dimensions not provided. So noted**
 - I. Drive-through lanes of financial institutions shall have a minimum of 3 vehicle stacking spaces, inclusive of the vehicle at the window. Minimum of 3 stacking spaces must be shown on the plan, otherwise variance would be required. So noted
- 3. <u>Bike Parking Layout (Section 5.16.6):</u> The applicant has provided the required bicycle parking with rack detail shown on sheet SP-3. The bicycle parking layout detail should be provided on the Final Site Plan submittal to verify conformance with ordinance requirements. So noted

4. <u>Lighting (Sec. 5.7)</u>: The ratio of the average light level of the surfaces being lit to the lowest light of the surface being lit shall not exceed 4:1. The applicant's calculations show a ratio of 23:1. The applicant shall make adjustments to the lighting plan to achieve more uniform illumination levels. In addition, parking areas shall not fall below 0.2 fc. Plans will be revised and provided with the Final Site Plan Submittal

Item	Required Code	Proposed	Meets Code	Comments
Zoning and Use Re	quirements			
Master Plan (adopted July 26, 2017)	Office research development and technology	Office	Yes	
Zoning (Effective January 8, 2015)	OST: Office Service and Technology	OST	Yes	
Uses Permitted (Sec 3.1.23.B & C)	Sec. 3.1.23.B Principal Uses Permitted. Sec. 3.1.23.C. – Special Land Uses Permitted.	Medical Office Stand-alone drive-thru ATM	No	Drive-thru ATM not an accessory use to the medical office. If proposed to remain, show the ATM clearly on the plans, with drive-through lane dimensions See response above
Height, bulk, densi	ty and area limitations (Sec	3.1.23.D)		
Public Street. (Sec. 5.12)	Frontage on a Public Street is required	The site has frontage and access on Fourteen Mile road	Yes	
Access To Major Thoroughfare (Sec. 5.13)	Access to Major Thoroughfare only Access to other roads only if other side of the street has multi-family or non-residential uses, or City makes a determination the property meets the requirements of this section	The site has access to Fourteen Mile Road	Yes	

Item	Required Code	Proposed	Meets Code	Comments
Minimum Zoning Lot Size for each Unit in Ac (Sec 3.6.2.D)	Except where otherwise provided in this Ordinance, the minimum lot area and width, and		NA	
Minimum Zoning Lot Size for each Unit: Width in Feet (Sec 3.6.2.D)	the maximum percent of lot coverage shall be determined on the basis of off-street parking, loading, greenbelt screening, yard setback or usable open space		NA	
Maximum % of Lot Area Covered (By All Buildings)	(Sec 3.6.2.D)	15.9 %	Yes	
Building Height (Sec. 3.1.23.D & Sec. 3.20.1)	46 feet or 3 stories Additional height can be proposed if met with the conditions listed in Section 3.20	21'-6"	Yes	Correct the building height discrepancy between elevation sheets and SP-2 Site Data The Site Data will be corrected.
Building Setbacks (Sec 3.1.23.D)			
Front @ Fourteen Mile (North)	50 ft.	50 ft.	Yes	Provide proposed setback dimensions on
Rear South	50 ft.	50 ft.	Yes	all sides of the building.
Side (East)	50 ft.	63 ft.	Yes	The proposed setback dimensions will be
Side (West)	50 ft.	55 ft.	Yes	added
Parking Setback (S	ec 3.1.23.D)Refer to applica	able notes in Sec 3.6.2		
Front @ Fourteen Mile (North)	20 ft.	Oft.		All non-compliant parking setbacks are
Rear South	20 ft.	35 ft.	Yes	existing non-conforming
Side (East)	20 ft.	39 ft.		setbacks.
Side (West)	20 ft.	6.57 ft.		
-	d Conditions (Sec 3.20)			
Additional Height (Sec 3.20.1)	Properties north of Grand River Avenue: Max height: 65 ft. with additional setbacks of 2 ft. for every 1 ft. in excess of 46 ft.	21'-6"	NA	
Required Parking Calculation (Sec 3.20.2.B)	A floor plan indicating different uses, leasable floor space used for calculating parking should be shown on the plans	Floor plans are provided	Yes	
Additional conditions for permitted uses in 3.1.23.B.ii – v (Sec 3.20.2.C)	Uses permitted under subsections 3.1.23.B.ii - v shall not be located on property sharing a common boundary with	Not applicable	NA	

Item	Required Code	Proposed	Meets Code	Comments
	property zoned for R-A, R-1, R-2, R-3, R-4 or MH district use unless conditions in section 3.20.2.C are met		Code	
Outdoor storage (Sec 3.20.2.D)	The outdoor storage of goods or materials shall be prohibited.	Unable to determine. Appears to comply	Yes	Specify where note has been added The note has been shown on sheet SP-2 under Site Data information.
Parking, Loading a	nd Dumpster Requirements			
Number of Parking Spaces Professional Office (Sec.5.2.12.D)	- For buildings up to 100,000 square feet, 1 space per 222 SF GLA 6,363 sf of office space Total required 29 spaces	Total proposed: 29 spaces	Yes	
Parking Space Dimensions and Maneuvering Lanes (Sec. 5.3.2)	 90° Parking: 9 ft. x 19 ft. 24 ft. two way drives 9 ft. x 17 ft. parking spaces allowed along 7 ft. wide interior sidewalks as long as detail indicates a 4" curb at these locations and along landscaping 	- 90° Parking: 9 ft. x 18.70 ft. - 24 ft. one way drives	Yes	Some drives less than 24' – existing condition
Parking stall located adjacent to a parking lot entrance(public or private) (Sec. 5.3.13)	- shall not be located closer than twenty-five (25) feet from the street right-of-way (ROW) line, street easement or sidewalk, whichever is closer	Not applicable	NA	
End Islands (Sec. 5.3.12)	 End Islands with landscaping and raised curbs are required at the end of all parking bays that abut traffic circulation aisles. The end islands shall generally be at least 8 feet wide, have an outside radius of 15 feet, and be constructed 3' shorter than the adjacent parking stall as illustrated in the Zoning Ordinance 	End islands provided	Yes	

Item	Required Code	Proposed	Meets Code	Comments
Barrier Free Spaces Barrier Free Code	For total 26 to 50 = 2 spaces including 2 van accessible	2 spaces are provided	Yes	
Barrier Free Space Dimensions Barrier Free Code	 8' wide with an 8' wide access aisle for van accessible spaces 8' wide with a 5' wide access aisle for regular accessible spaces 	Both space meet van accessible dimensions	Yes	
Barrier Free Signs Barrier Free Code	One sign for each accessible parking space.	Signs are proposed	Yes	
Minimum number of Bicycle Parking (Sec. 5.16.1)	Five (5) percent of required automobile spaces, minimum two (2) spaces For 29 Office spaces,2 bike racks are required	2 bike spaces with one rack proposed	Yes	
Bicycle Parking General requirements (Sec. 5.16.1)	 No farther than 120 ft. from the entrance being served When 4 or more spaces are required for a building with multiple entrances, the spaces shall be provided in multiple locations Spaces to be paved and the bike rack shall be inverted "U" design Shall be accessible via 6 ft. paved sidewalk 	Distance appears to be in conformance Location within 120 feet. Detail shown on SP-3	Yes	
Bicycle Parking Lot layout (Sec 5.16.5) (Sec 5.16.6)	Parking space width: 6 ft. One tier width: 10 ft. Two tier width: 16 ft. Maneuvering lane width: 4 ft. Parking space depth: 2 ft. single, 2 ½ ft. double	Not provided The proposed location appears to be smaller than the minimum requirements	No	Provide the bike parking layout plan. Indicate the sheet number where the comment is addressed (C-2 not found in plan set) It was a typo with the sheet reference. The bike parking layout has been shown on sheet SP-2
Loading Spaces Sec. 5.4.1	 Within the OS districts, loading space shall be provided in the rear yard or in the case of a double frontage lot, in the interior side yard, in the ratio of five (5) square feet per front foot of building up to a total area of three- 	A loading space is provided - 400 square feet	Yes	

Item	Required Code	Proposed	Meets Code	Comments
	hundred sixty (360) square feet per building.			
Dumpster Sec 4.19.2.F	 Located in rear yard Attached to the building or No closer than 10 ft. from building if not attached Not located in parking setback If no setback, then it cannot be any closer than 10 ft., from property line. Away from Barrier free Spaces 	Proposed in the rear yard Maintains 10 ft. setback from the property line	Yes	
Dumpster Enclosure Sec. 21-145. (c) Chapter 21 of City Code of Ordinances	 Screened from public view A wall or fence 1 ft. higher than height of refuse bin And no less than 5 ft. on three sides Posts or bumpers to protect the screening Hard surface pad. Screening Materials: Masonry, wood or evergreen shrubbery 	Provided	Yes	
Sec. 5.7	Photometric plan and exterior lighting details needed at time of Final Site Plan submittal	A lighting and photometric plan is provided at this time		Refer to comments below
Roof top equipment and wall mounted utility equipment Sec. 4.19.2.E.ii	- All roof top equipment must be screened and all wall mounted utility equipment must be enclosed and integrated into the design and color of the building	Rooftop equipment is proposed	Yes	
Roof top appurtenances screening	Roof top appurtenances shall be screened in accordance with applicable facade regulations, and shall not be visible from any street, road or adjacent property.	Screening proposed	Yes	

Item	Required Code	Proposed	Meets Code	Comments
Non-Motorized Fac	ilities		•	
Public Sidewalk Article XI. Off- Road Non- Motorized Facilities	Fourteen Mile Road: 6 feet sidewalk	A six feet sidewalk exists along Fourteen Mile Road	Yes	
Pedestrian Connectivity	Assure safety and convenience of both vehicular and pedestrian traffic both within the site and in relation to access streets	Proposed connection from the site to public sidewalk	Yes	
Building Code and	Other Requirements			
Building Code	Building exits must be connected to sidewalk system or parking lot.	All exits appear to be connected to sidewalk	Yes	
Design and Construction Standards Manual	Land description, Sidwell number (metes and bounds for acreage parcel, lot number(s), Liber, and page for subdivisions).	Legal description for the all the parcel is provided	Yes	
General layout and dimension of proposed physical improvements	Location of all existing and proposed buildings, proposed building heights, building layouts, (floor area in square feet), location of proposed parking and parking layout, streets and drives, and indicate square footage of pavement area (indicate public or private).	Provided	Yes	
Economic Impact	 Total cost of the proposed building & site improvements Number of anticipated jobs created (during construction & after building is occupied, if known) 	Not provided	Yes	Information required as part of the response letter prior to Planning Commission meeting Total cost of the proposed building and site improvements is \$520,000. Number of anticipated jobs created: New building will employ 10-12 people During construction +/-35-42 will be emploed.
Site Addressing	- The applicant should contact the Building Division for an address prior to applying for a building permit.	Not required. Existing address	Yes	

Item	Required Code	Proposed	Meets Code	Comments
Development/ Business Sign	 Signage can be reviewed as part of the site plan to identify any potential conflicts with site elements or deviations required Separate application Signs shall be installed within 60 days after the permit being issued A application should be submitted if a ZBA deviation is required 	Signage is not reviewed with this site plan.		For further information contact Ordinance Enforcement at 248-347-0438.
Project and Street naming	Some projects may need approval from the Street and Project Naming Committee.	This project does not need approval of the Project Name	NA	
Property Split	All property splits and combination must be submitted to the Assessing Department for approval.	No split or combination proposed	NA	
Lighting and Photo	metric Plan (Sec. 5.7)			
Intent (Sec. 5.7.1)	Establish appropriate minimum levels, prevent unnecessary glare, reduce spillover onto adjacent properties & reduce unnecessary transmission of light into the night sky	A lighting and photometric plan is provided at this time	Yes	
Lighting Plan (Sec. 5.7.A.i)	Site plan showing location of all existing & proposed buildings, landscaping, streets, drives, parking areas & exterior lighting fixtures	Provided	Yes	
Building Lighting (Sec. 5.7.2.A.iii)	Relevant building elevation drawings showing all fixtures, the portions of the walls to be illuminated, illuminance levels of walls and the aiming points of any remote fixtures.	Provided	Yes	
Lighting Plan (Sec.5.7.2.A.ii)	Specifications for all proposed & existing lighting fixtures	Provided Provided	Yes	
	1	Provided Provided	Yes Yes	

Item	Required Code	Proposed	Meets Code	Comments
	Fixture height	Provided	Yes	
	Mounting & design	Provided	Yes	
	Glare control devices	Provided	Yes	
	Type & color rendition of lamps	LED	Yes	
	Hours of operation	Provided	Yes	
	Photometric plan illustrating all light sources that impact the subject site, including spill-over information from neighboring properties			
Maximum Height (Sec. 5.7.3.A)	Height not to exceed maximum height of zoning district (or 25 ft. where adjacent to residential districts or uses	Not adjacent to residential districts. 18' max shown	Yes	
Standard Notes (Sec. 5.7.3.B)	 Electrical service to light fixtures shall be placed underground Flashing light shall not be permitted Only necessary lighting for security purposes & limited operations shall be permitted after a site's hours of operation 	Notes provided	Yes	
Security Lighting (Sec. 5.7.3.H) Lighting for security purposes shall be directed only onto the area to be secured.	 All fixtures shall be located, shielded and aimed at the areas to be secured. Fixtures mounted on the building and designed to illuminate the facade are preferred 	Noted	Yes	
Average Light Levels (Sec.5.7.3.E)	Average light level of the surface being lit to the lowest light of the surface being lit shall not exceed 4:1	Parking area: 23:1	No	Adjust lighting levels to not exceed 4:1 ratio The revised plans will be provided with the Final Site Plan submittal.
Type of Lamps (Sec. 5.7.3.F)	Use of true color rendering lamps such as metal halide is preferred over high & low pressure sodium lamps	LED	Yes	
Min. Illumination	Parking areas: 0.2 min	0.1 min	No	Adjust to meet min. level The revised plans will be provided with the Final Site Plan submittal.

Preliminary Site Plan: Planning Review Summary Chart

Item	Required Code	Proposed	Meets Code	Comments
(Sec. 5.7.3.k)	Loading & unloading areas: 0.4 min	0.5 min	Yes	
	Walkways: 0.2 min	0.2 min	Yes	
	Building entrances, frequent use: 1.0 min	1.3 min	Yes	
	Building entrances, infrequent use: 0.2 min	0.2 min	Yes	
Max. Illumination adjacent to Non- Residential (Sec. 5.7.3.K)	When site abuts a non- residential district, maximum illumination at the property line shall not exceed 1 foot candle	Does not exceed 1.0	Yes	
Cut off Angles (Sec. 5.7.3.L)	when adjacent to residential districts - All cut off angles of fixtures must be 90° - maximum illumination at the property line shall not exceed 0.5 foot candle	Not adjacent to residential district	Yes	

NOTES:

- 1. This table is a working summary chart and not intended to substitute for any Ordinance or City of Novi requirements or standards.
- 2. The section of the applicable ordinance or standard is indicated in parenthesis. Please refer to those sections in Article 3, 4 and 5 of the zoning ordinance for further details
- 3. Please include a written response to any points requiring clarification or for any corresponding site plan modifications to the City of Novi Planning Department with future submittals.

Comments:

The Preliminary Site Plan meets the general requirements of Chapter 11 of the Code of Ordinances, the Storm Water Management Ordinance and the Engineering Design Manual with the following exceptions, which can be addressed at Final Site Plan submittal: All comments listed below will be addressed with the Final Site Plan Submittal.

General

- 1. Correct the "KSI DETAILS" sheet to SP-4 to match the sheet index on cover sheet.
- 2. Provide a note on the plans that all work shall conform to the current City of Novi standards and specifications.
- 3. Only at the time of Stamping Set submittal, provide the City's standard detail sheets for storm sewer (2 sheets- rev. 02/16/2018) and paving (2 sheets-rev. 03/05/2018). These details can be found on the City's website at this location: http://cityofnovi.org/Government/City-Services/Public-Services/Engineering-Division/Engineering-Standards-and-Construction-Details.aspx
- 4. Provide a note that compacted sand backfill (MDOT sand Class II) shall be provided for all utilities within the influence of paved areas (the proposed storm sewer).
- 5. Indicate that at least 18-inch vertical clearance will be provided between the proposed domestic water lead and the existing storm sewer at their crossing.
- 6. Provide a note stating if dewatering is anticipated or encountered during construction a dewatering plan must be submitted to the Engineering Division for review.
- 7. City Engineering Division will remain in contact with the applicant regarding the ongoing Final Site Plan on the adjacent Speedway property.

Water Main

- 8. As noted on the plans, abandonment of the existing well must comply with Oakland County Health Department standards.
- 9. Noted that Applicant will provide a response from Commerce Township prior to the final acceptance of the plans by the City of Novi.

Sanitary Sewer

10. Add a detail for the cleanout to the plans.

Storm Sewer

- 11. Label storm sewer pipe lengths, materials, class, and slopes in the plan view.
- 12. Provide a schedule listing the casting type, rim elevation, diameter, and invert sizes/elevations for each proposed, adjusted, or modified storm structure on the utility plan. Round castings shall be provided on all catch basins except curb inlet structures.
- 13. A minimum cover depth of 3 feet shall be maintained over all proposed storm sewer. In situations where the minimum cover <u>cannot</u> be achieved, Class V

- pipe must be used with an absolute minimum cover depth of 2 feet. An explanation shall be provided where the cover depth cannot be provided.
- 14. Provide a 0.1-foot drop in the downstream invert of the proposed manhole, where a change in direction of greater than 30 degrees occurs.

Storm Water Management Plan

- 15. The Storm Water Management Plan for this development shall be designed in accordance with the Storm Water Ordinance and Chapter 5 of the Engineering Design Manual.
- 16. After review, the KSI manufactured treatment system will be allowed for this project.

Paving & Grading

- 17. Provide spot elevations at the intersection of the proposed sidewalk connection with the existing 14 Mile Road sidewalk. Also, switch the detectable warning surface from the intersection with existing sidewalk to the parking lot curb line (to match the proposed ramp on the other side of the aisle).
- 18. Verify the slopes along the ingress/egress routing to the building from the barrier-free stalls comply with Michigan Barrier-Free regulations. Show grades for top of pavement, top of walk, and existing building finish floor.
- 19. For proposed curb, clearly indicate standard (pitch-in) versus reverse (pitch-out) curb in the plan view.

Soil Erosion and Sediment Control

20. A SESC permit is required, due to the site being within 500 feet of a wetland. A full review has not been done at this time. The review checklist detailing all SESC requirements is attached to this letter. Please submit a SESC permit application under a separate cover. The application can be found on the City's website at http://cityofnovi.org/Reference/Forms-and-Permits.aspx.

The following must be submitted at the time of Final Site Plan submittal:

- 21. An itemized construction cost estimate must be submitted to the Community Development Department at the time of Final Site Plan submittal for the determination of plan review and construction inspection fees. This estimate should only include the civil site work and shall not include any costs associated with construction of the building or any demolition work. The cost estimate must be itemized for each utility (water, sanitary, storm sewer), onsite paving, right-of-way paving (including proposed right-of-way), grading, and the storm water basin (basin construction, control structure, pretreatment structure and restoration).
- 22. A recent title search and legal escrow funds must be submitted to the Community Development Department for review and approved by the Engineering Division and the City Attorney prior to getting executed.

The following must be addressed prior to construction:

- 23. A pre-construction meeting shall be required prior to the commencement of any site work. Please contact Sarah Marchioni in the Community Development Department to setup a meeting (248-347-0430).
- 24. A City of Novi Grading Permit will be required prior to any grading on the site. This permit will be issued at the pre-construction meeting (no application fee).
- 25. A Soil Erosion Control Permit must be obtained from the City of Novi. Contact Sarah Marchioni in the Community Development Department (248-347-0430) for forms and information.
- 26. A permit for work within the right-of-way of 14 Mile Road must be obtained from the City of Novi. The application is available from the City Engineering Division and should be filed at the time of Final Site Plan submittal. Please contact the Engineering Division at 248-347-0454 for further information.
- 27. A permit for work within the right-of-way of 14 Mile Road must be obtained from the Road Commission for Oakland County (RCOC). Please contact the RCOC (248-858-4835) directly with any questions. The applicant must forward a copy of this permit to the City. Provide a note on the plans indicating that all work within the road right-of-way will be constructed in accordance with RCOC standards.
- 28. Construction Inspection Fees will be determined once the construction cost estimate is submitted and must be paid prior to the pre-construction meeting.
- 29. A street sign financial guarantee in an amount to be determined (\$400 per traffic control sign proposed) must be posted with Community Development.

To the extent this review letter addresses items and requirements that require the approval of/or a permit from an agency or entity other than the City, this review shall not be considered an indication or statement that such approvals or permits will be issue d .

INTERNAL SITE OPERATIONS


The following comments relate to the on-site design and traffic flow operations.

- 1. The applicant is proposing varying aisle widths, from 19.51' to 25.37'. The wider than standard areas are due to existing infrastructure and so are acceptable. The narrower than standard areas are all one way operations and are also acceptable. So noted
- 2. The applicant has indicated a trash receptacle. The positioning conflicts with vehicle movement while in use, due to the one-way circulation. The applicant should either ensure the operations of trash removal do not occur during business hours or relocate the trash receptacle. The operations of trash removal will not occur during business hours.
- 3. The applicant has indicated a loading zone and provided truck turning movements to confirm accessibility. No comments.
- 4. The applicant has indicated they intend to maintain the currently existing drive-through ATM. Low usage is reported by the applicant (approximately five (5) vehicles in two (2) hours) and the parking spaces near the ATM are to be reserved for employee use. No comments
- 5. Parking Facilities
 - a. The applicant should refer to the Planning Review letter for information related to parking space requirements within and around the site. So noted
 - b. The applicant is removing one parking space from the existing row of 19 spaces along the west side of the site, for a total of 18. No comments
 - c. The applicant has indicated 6" proposed curb heights. No comments
 - d. The applicant is proposing two (2) accessible spaces. No comments
 - i. The applicant has indicated the locations of sidewalk ramps near the accessible parking spaces.
 - ii. The applicant has indicated which space is van accessible.
 - e. The applicant has indicated two (2) proposed bicycle parking spaces.
 - The applicant should indicate layout of bicycle parking in future submittals. Refer to Section 5.16
 of the City's Zoning Ordinance for City requirements. More details will be provided with the Final
 Site Plan submittal.
 - 1. The height of the bike rack meets the requirement of 36". So noted
 - 2. Note that a six foot accessible route is required from the adjacent street to the bicycle parking facilities. Has been provided.
- 6. Sidewalk Requirements
 - a. The applicant has indicated a proposed sidewalk connection to the site from the existing sidewalk along 14 Mile Road. Aproposed sidewalk ramp should be included at this connection to meet the proposed ramp on the other side of the aisle. The revised plans will be provided with the Final Site Plan submittal.

- i. The applicant has included the latest Michigan Department of Transportation (MDOT) sidewalk ramp detail for type R but should include any other information from the detail that is applicable. The revised plans will be provided with the Final Site Plan Submittal.
- The applicant should include all proposed sidewalk width dimensions in future submittals. The revised plans will be provided with the Final Site Plan Submittal

SIGNING AND STRIPING

- 1. All on-site signing and pavement markings shall be in compliance with the Michigan Manual on Uniform Traffic Control Devices (MMUTCD).
 - a. The applicant has indicated proposed signs on the site plans with a signing quantities table. The table should include additional details (proposed size) in future submittals. The revised plans will be provided with the Final Site Plan Submittal
 - b. The applicant should indicate any existing signs that are to be removed. The revised plans will be provided with the Final Site Plan Submittal
- 2. The applicant should indicate all of the proposed signing on site and provide notes and details related to the proposed signing. The revised plans will be provided with the Final Site Plan Submittal
 - a. Traffic control signs shall use the FHWA Standard Alphabet series.
 - b. Traffic control signs shall have High Intensity Prismatic (HIP) sheeting to meet FHWA retroreflectivity requirements.
- 3. The applicant has included the following notes. The revised plans will be provided with the Final Site Plan Submittal
 - a. Single signs with nominal dimensions of 12" x 18" or smaller in size shall be mounted on a galvanized 2 lb. U-channel post. Multiple signs and/or signs with nominal dimension greater than 12" x 18" shall be mounted on a galvanized 3 lb. or greater U-channel post as dictated by the weight of the proposed signs.
 - b. The applicant should indicate a bottom height of 7' from final grade for all signs installed.
 - c. The applicant should indicate that all signing shall be placed 2' from the face of the curb or edge of the nearest sidewalk to the near edge of the sign.
- 4. The applicant should include details for the proposed color of the pavement markings. The applicant has indicated striping shall be 4" wide. The revised plans will be provided with the Final Site Plan Submittal
 - a. The standard parking spaces shall be striped with white stripes.
 - b. The accessible parking spaces and associated aisle should be striped with bluestripes.
 - c. Where a standard space is adjacent to an accessible space, abutting blue and white stripes shall be installed.
- 5. The applicant has provided a detail for the proposed international symbol for accessibility pavement markings that may be placed in the accessible parking space. The symbol shall be white or white with a blue background and white border with rounded corners. The revised plans will be provided with the Final Site Plan Submittal





April 24, 2020

Lindsay Bell Planner City of Novi 45175 Ten Mile Rd. Novi, MI 48375

RE: Building addition at 39465 W. 14 Mile Rd. 20-05 Behavioral Care Solutions - JSP 20-05

Dear Lindsay,

In response to the latest review letters we are providing the following information.

1. PDF copies of all the exterior finish materials.

Please let me know if you have any comments or questions,

Sincerely,

Derek Slupka

Derek Slupka Architect

April 23, 2020





Specifications

'Grand Blanc Cement Products'

Splitface

White



April 23, 2020

Existing Brick





Specifications

Manufacturer: TBD

White

Belden Brick Alaska White Dart-tex

7 5/8" x 3 5/8" x 2 1/4"



April 23, 2020

Metal Roof



Specifications

'ATAS International, Inc.'

Standing Seam- Colonial Seam

24 ga. Metallic Coated Steel

12" O.C.


Standard Finish

Charcoal Grey (62)



April 23, 2020

Store Front/ Awning




Specifications

Clear Anodized Aluminum



April 23, 2020



Specifications

'Sherwin Williams'

SW 7651 Front Porch

Eggshell



April 23, 2020

EIFS Tower Paint

Specifications

'Sherwin Williams'

SW 7651 Front Porch

Eggshell



April 23, 2020



Specifications

'Sherwin Williams'

SW 7005 Pure White

Eggshell



April 23, 2020

Limestone Light Detail



Specifications

'Coronado Stone Products'

Smooth Limestone

White Sands



April 23, 2020

Precast Sill



Specifications

'Arriscraft'


GS315 White Rocked

5 1/2" W x 3 1/8" H x 23 5/8" L



April 23, 2020

Metal Roof Top Screening



Specifications

'ATAS International, Inc.'

Opaline OPW

Concealed Fastener

24 ga. Metallic Coated Steel

Medium Bronze (03)

Smooth Texture



BUILDING ADDITION Section 1, City of Novi, Oakland County, MI PRELIMINARY SITE PLAN Prepared For Behavioral Care Solutions

OWNER

Behavioral Care Solutions 39465 W. 14 Mile Rd. Novi, MI 48377

Robert A. Clemente Phone: (248) 859-3900 Fax: (888) 483-0118

CIVIL ENGINEER

Orman Engineering, LLC 5476 Vivian Lane Waterford, MI 48327 Phone (248) 682-6001

Email: $\stackrel{\frown}{alex}\stackrel{\frown}{\Box}$ ormanengineering.com

Contact: Mr. Alexander Orman, P.E.

ARCHITECT

DS Architects 7300 Dixie Hwy. Clarkston, MI 48346

Derek Slupka

Phone: (248) 605-2030 Cell Phone: (248) 310-3899

LANDSCAPE ARCHITECT

Deak Planning & Design Steve Deak, RLA, LEED AP

Phone: (866) 355-4202 Cell Phone: (248) 444-7892



Lo ation Ma

SHEET INDEX

NO.	SHEET	NAME

SP-1 COVER SHEET SP-2 SITE PLAN SP-3 DETAILS SP-4 KSI DETAILS

SP-5 TRUCK ROUTE PLAN
1 TOPOGRAPHIC/BOUN

TOPOGRAPHIC/BOUNDARY SURVEY

A-3 FLOOR PLAN
A-8 ELEVATIONS
LP-1 SITE LANDSCAPE

LP-2 LANSCAPE REQUIREMENTS / CITY SPECS.

V-2 PHOTOMETRIC PLAN (2 SHEETS)

ISSUANCE DATE:

DATE REVISION OR SUBMITTAL
01/23/2020 SUBMITTAL FOR PRE-APPLICATION REVIEW
03/19/2020 SUBMITTAL FOR SITE PLAN REVIEW

LEGAL DESCRIPTION

LEGAL DESCRIPTION: WARRANTY DEED LIBER 53148, PAGE 565
A PARCEL OF LAND IN THE NORTHEAST 1/4 OF SECTION 1, TOWN 1 NORTH,
RANGE 8 EAST, CITY OF NOVI, OAKLAND COUNTY, MICHIGAN. DESCRIBED AS:
BEGINNING AT A POINT DISTANCE SOUTH 87 DEGREES 24 MINUTES 33
SECONDS WEST 360.00 FEET AND SOUTH 02 DEGREES 30 MINUTES 22
SECONDS EAST 70.00 FEET FROM THE NORTHEAST SECTION CORNER;
THENCE SOUTH 02 DEGREES 30 MINUTES 22 SECONDS EAST 200.00 FEET;
THENCE SOUTH 87 DEGREES 24 MINUTES 33 SECONDS WEST 200.00 FEET;
THENCE NORTH 02 DEGREES 30 MINUTES 22 SECONDS WEST 200.00 FEET;
THENCE NORTH 87 DEGREES 24 MINUTES 33 SECONDS EAST 200.00 FEET;
THENCE NORTH 87 DEGREES 24 MINUTES 33 SECONDS EAST 200.00 FEET;
TO BEGINNING.




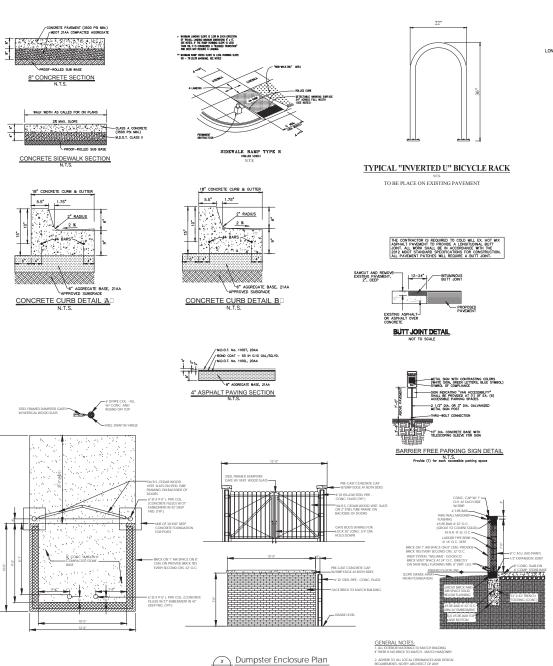


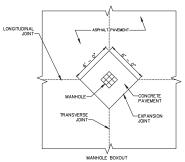
Civil Engineers • Land Planning Land Surveying Orman Engineering, LLC

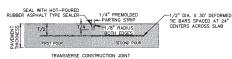
Orman Engineering, LLC 5476 Vivian Lane Waterford, MI 48327 phone: 248.682.6001 email: alex@ormanengineering.com

CITY FILE # JSP20-0005 Orman Engineering LLC # 1265









STRUCTURE BOXOUT DETAIL



Map Unit Legend

Map Unit Symbol	Map Unit Name	Acres in AOI	Percent of AOI
108	Mariette sandy loam, 1 to 6 percent slopes	29.2	33.40
10C	Mariette sandy loam, 6 to 12 percent slopes	21.5	24.60
10D	Mariette loam, 12 to 18 percent slopes	4.1	4.70
11B	Capac sandy loam, 0 to 4 percent slopes	10.6	12.1
12	Brookston and Colwood loams	3.1	3.60
27	Houghton and Adrian mucks	6.4	7.3
36A	Metamora sandy loam, 0 to 3 percent slopes	7.3	8.30
42	Pits	0.1	0.10
448	Riddles sandy loam, 1 to 6 percent slopes	2.7	3.10
BntadB	Blount loam, 0 to 4 percent slopes	2.6	2.90
Totals for Area of Interest		87.5	100.00

SCHEDULE I E MA E IAL

USE STORM SEWER: WATER SERVICE: MA E IAL C76 CL IV RCP 1" TYPE "K" COPPER



Orman Engineering, LLC 5476 Vivian Lane Waterford, MI 48327 phone: 248.682.6001 emait alex@ormanengineering.cc

BUILDING ADDITION

CLIENT Behavioral Care Solutions 39465 W. 14 Mile Rd. Novi, MI 48377

Robert A. Clemente Phone: (248) 859-3900 Fax: (888) 483-0118

SEAL

DETAILS

39465 W. 14 Mile Rd. Novi, MI 48377



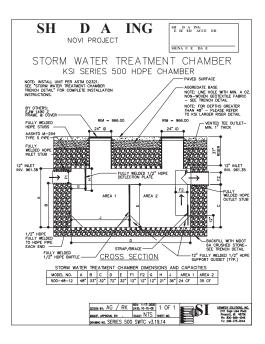
			_		
03-19-2020					
01-23-2020	SUB.	FOR	PRE-	APP.	REV.
Date	Des	crin	tion		
Ditte	Des	спр			
Designe	d by	:1	Drav	vn by	/:
A.O.			S D		
A.O.			3.D	.IVI.	


A.O.	S.D.M.
Approved by:	Date:
A.O.	01-15-2020


Scale: 1" = 20□

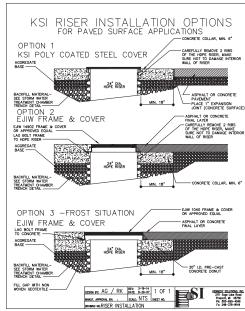
Job No.: 1265

SP-3











Orman Engineering, LLC 5476 Vivian Lane Waterford, MI 48327 phone: 248.682.6001 email: alex@ormanengineering.c

CLIENT Behavioral Care Solutions 39465 W 14 Mile Rd

Robert A. Clemente Phone: (248) 859-3900 Fax: (888) 483-0118

SEAL

SI DETAILS

Novi. MI 48377

Know what's below Call before you dig.

ı	

03-19-2020 SUB, FOR SITE PLAN REV 01-23-2020 SUB. FOR PRE-APP. REV

A.O. S.D.M.

A.O. 01-15-2020 Scale:

SP-3

1" = 20□ Job No.: S

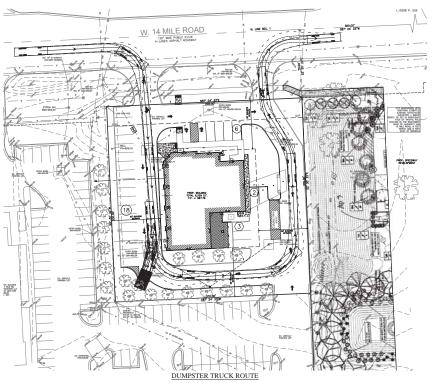
1265

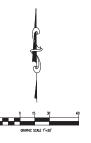
SIE I IE R S EET SI Series S T sed n irn rtiesie

State: MI	Project: Novi project	
NCDC Station: Detroi	t City Airport	
Data Range: 5.5 yrs o	of 15 min. percipitation data	
Site Area (acres):	0.92	
Runoff Coeff:	0.78	
Desired Minimum Rea	noval Efficiency:	80□
KSI Model:		
Net Annual TSS Rem	oval Effic: :	84.57
Oil/Floatables Storage		
Sediment Storage Ca	pacity (cu. Yds)	

Rainfall Interval		Total	Removal	Relative
Point	Operating	Rainfall	Efficiency	Efficiency
(in./hr.)	Rate (cfs)	(0)	(0)	(0)
0.080	0.0574	34.40	97.03	33.38
0.160	0.1148	18.20	94.12	17.13
0.240	0.1722	9.40	91.28	8.58
0.320	0.2296	5.70	88.50	5.04
0.400	0.2870	3.30	85.78	2.83
0.480	0.3444	3.10	83.13	2.58
0.560	0.4019	2.20	80.55	1.77
0.640	0.4593	3.10	78.03	2.42
0.720	0.5167	2.10	75.57	1.59
0.800	0.5741	1.60	73.18	1.17
0.880	0.6315	2.00	70.86	1.42
0.960	0.6889	1.00	68.60	0.69
1.040	0.7463	1.50	66.40	1.00
1.120	0.8037	1.20	64.27	0.77
1.200	0.8611	1.30	62.20	0.81
1.280	0.9185	1.10	60.20	0.66
1.360	0.9759	0.90	58.27	0.52
1.440	1.0333	0.70	56.39	0.39
1.520	1.0908	0.70	54.59	0.38
1.600	1.1482	0.30	52.84	0.16
2.000	1.4352	2.00	45.10	0.90
2.400	1.7222	0.80	38.98	0.31
2.800	2.0093	0.20	34.47	0.07
	Total		•	
	Cumulative		Net	
	Rainfall =	96.80	Annual □=	84.57

Note: Removal efficiency is calculated based on field test results on the 1500 Unit for a 75 micron particle sile. Equation of a best fit curve through the data for a 75 micron particle si.e. Equation of a and scaled to a 500 Unit is shown below. y = 9.8234 x/2 - 52.351 x + 100 y = removal efficiency in □ x = operating rate (cfs)







Orman Engineering, LLC 5476 Vivian Lane Waterford, MI 48327 phone: 248.682.6001 email: alex@ormanengineering.cc

Behavioral Care Solutions 39465 W. 14 Mile Rd. Novi, MI 48377

Robert A. Clemente Phone: (248) 859-3900 Fax: (888) 483-0118

DELIVERY TRUCK

Lock to Lock Time : 6. Geet

18.00

feet :8.20

: 7.84

: 41.8

14.59°

Steering Angle

Width Track

W. 14 MILE ROAD

PROP. BUILDING TOTAL 6,329 S.F. F.F. = 967,76

DELIVERY TRUCK ROUTE

TRUCK TEMPLATE USED

TRUC ROUTE PLAN

PROJECT LOCATION
Se tion 1
39465 W. 14 Mile Rd.
Novi, MI 48377



S.D.M.

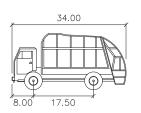
A.O. 01-15-2020

SP-5 1265



A.O.

Scale: 1" = 30□ Job No.:

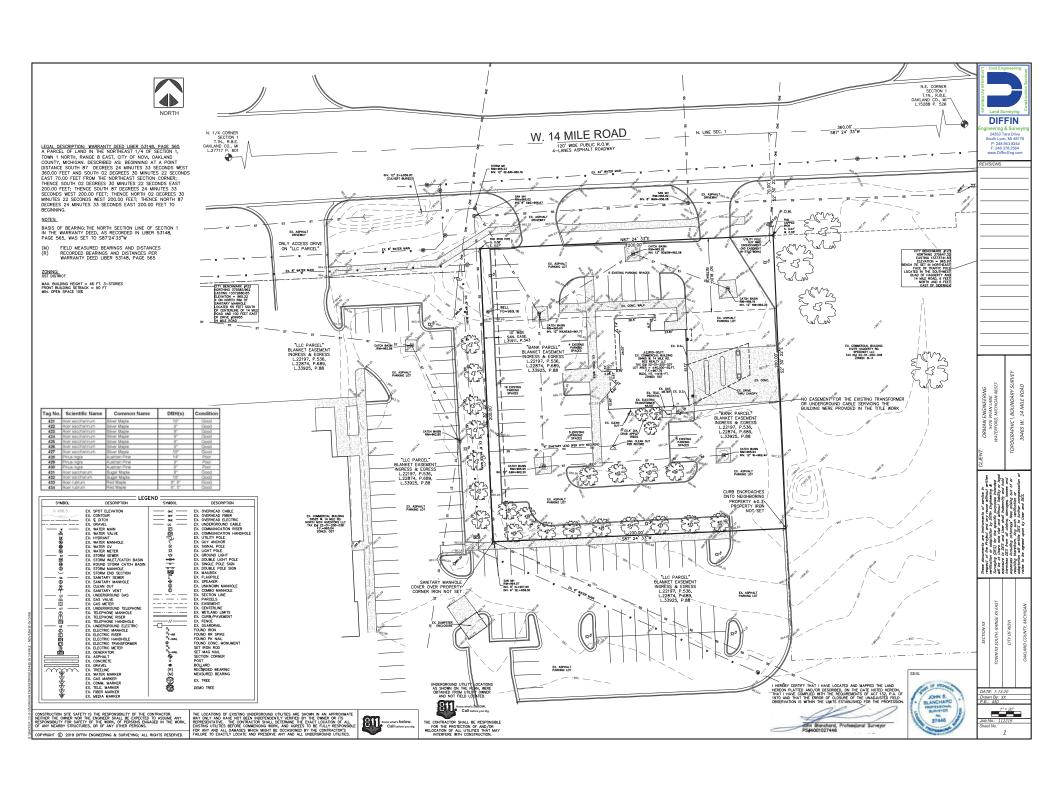


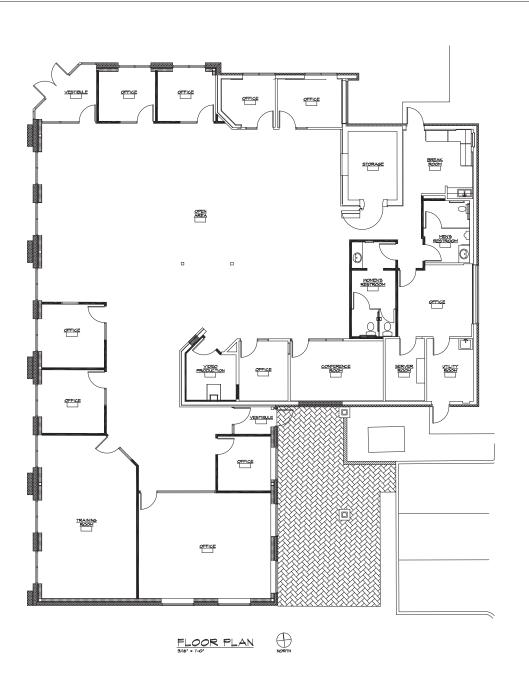
feet

Width : 8.50 Track :7.50
Lock to Lock Time :6.0 Steering Angle : 40.0

DUMPSTER TRUCK

TRUCK TEMPLATE USED







7300 DIXIE HWY. CLARKSTON, MI PHONE FAX WEB DS

IE HWY. #600 DN, MI 48346 248.605.2030 248.605.2030 DSARCHITECTS.COM



BEHAVIORAL CARE SOLUTIONS

Drawing Title FLOOR PLAN

17-40-146

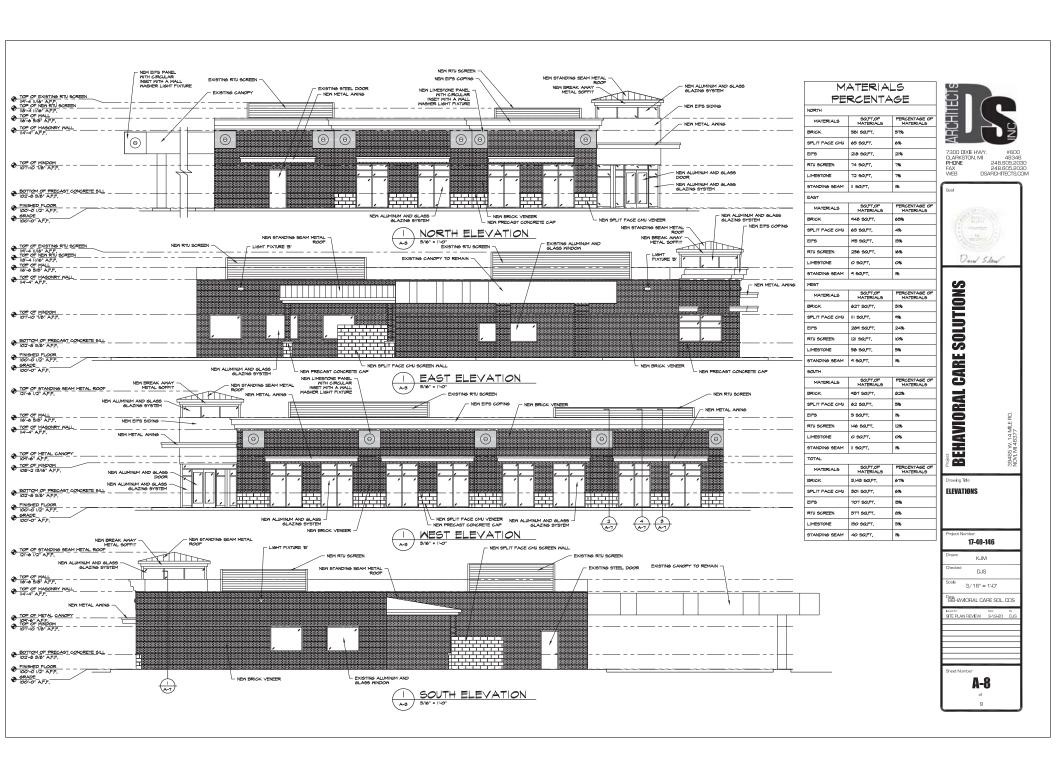
DJS

3/16" = 1'-0"

BEHAVIORAL CARE SOL. CDS

SITE PLAN REVIEW 3-19-20 D.

A-3





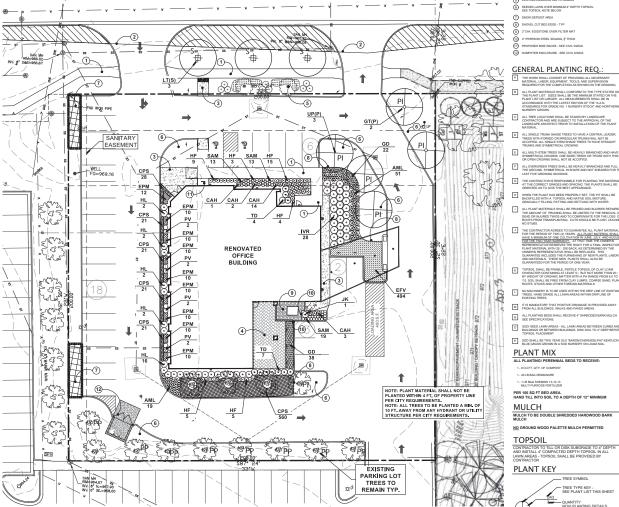
1/

NOVI SPECIFICATIONS

These requirements supersede all other planting requirements or specifications.

QUAN.	KEY	COMMON/ BOTANICAL NAME	SIZE	SPEC.	UNIT	TOTAL
2	GT(P)	Skyline Thornless Honeylocust Gleditsia t. 'Skyline'	3" cat.	888	\$ 400.00	\$ 800,00
3	UP(P)	Princeton Elm Ulmus americana Princeton'	3" Cal.	B&B	\$ 400.00	\$ 1,200.00
0.5	SHREDDE	ID HARD BARK MULCH (C.Y.)			\$ 35.00	\$ 17.50
					TOTAL:	\$ 2,490,00
PLAN	IT LIST	- Street Trees				
QUAN.	KEY	COMMON/ BOTANICAL NAME	SIZE	SPEC.	UNIT	TOTAL
3	LT(S)	Tulip Tree Liriodendron tulipfera	3" Cal.	888	\$ 400.00	\$ 1,200.00
0.25	SHREDDE	ED HARD BARK MULCH (C.Y.)			\$ 35.00	\$ 8.75
					TOTAL:	\$ 1,208.75
PLAN	IT LIST	- Foundation Plants				
QUAN.	KEY	COMMON/ BOTANICAL NAME	SIZE	SPEC.	UNIT	TOTAL
70	AML.	Low Scape Black Chokeberry Aronia m. 'Low Scape Mound'	3 gal.	Cont.	\$ 50.00	\$ 3,500.00
20	CAH	Hummingbird Summersweet Clethora ainifolia Hummingbird	3 gal.	Cont.	\$ 50.00	\$ 1,000.00
24	HL	Little Quick Fire Hydrangea Hydrangea p. Little Quick Fire*	5 gal.	Cont.	\$ 50.00	\$ 1,200,00
28	NR	Red Sprite Holly liex verticillata Red Sprite'	5 gal.	Cont.	\$ 50.00	\$ 1,400.00
1	JK	Ketter Juniper J. Ketlerii'	5" Ht.	888	\$ 50.00	\$ 50.00
11	TD	Dense Yew Taxus x m. Densiformis'	30" ht.	888	\$ 50.00	\$ 550,00
672	CPS	Pennsylvania Sedge Carex pensylvanica	1 Gal.	Cont.	\$ 16.00	\$ 10,080.00
108	EPM	Pixie Meadowbrite Purple Coneflower Echinacea Pixie Meadowbrite'	1 Gal.	Cont.	\$ 15.00	\$ 1,620.00
59	GD	Dily's Geranium Geranium x 'Dily's'	1 Gal.	Cont.	\$ 15.00	\$ 885.00
41	HF	Francee Hosta Hosta Francee'	1 gal.	Cont.	\$ 16.00	\$ 615.00
•	PV	Shenandoah Switchgrass Pannicum virgatum Shenandoah*	3 gal.	Cont.	\$ 16.00	\$ 120.00
45	SAM	Autumn Moor Grass Sesieria autumnatis	1 Gal.	Cont.	\$ 15.00	\$ 675.00
494	EFV	Purpleleaf Wintercreeper Euonymus f. 'Coforatus'	38 / flat	Cont.	\$ 15.00	\$ 195.00
36		ID HARD BARK MULCH (C.Y.)			\$ 35.00	\$ 1,260.00
246	SERDED	AWN (S.Y.) - 2,214 S.F.			\$ 3.00	\$ 738.00

NOTE: CONTRACTOR TO VERIFY ALL PLANT QUANTITIES ON SITE



FOURTEEN MILE ROAD

SITE PLANTING PLAN

SCALE: 1/16" = 1'-0"

1. NO OVERHEAD UTILITIES EXIST OR ARE PROPOSED ON SITE.

2. SEE CIVIL DRAWINGS FOR SOIL MAP AND TYPES PRESENT ON SITE.

3 SEE CIVIL DRAWINGS FOR PRESERVED TREE INVENTORY

STREET TREES PARKING LOT INTERIOR TREES

PLANTING KEY

PARKING LOT PERIMETER TREES



NOT TO BE USED AS CONSTRUCTION DRAWING





IRRIGATION

- TREE SYMBOL

NOTE KEY: • 1 (2) 25:CLEAR VISION TRIANGLE

NEW PATIO - SEE CIVIL DWGS.

2" DIA. EGGSTONE OVER FILTER MAT



143 cadycentre #79 northville, mi 48167



Orman Engineering, LLC 5476 Vivian Lane Waterford, MI 48327 phone: 248.682.6001 email: alex@ormanengineering.

39465 W 14 Mile Rd

Robert A. Clemente Phone: (248) 859-3900 Fax: (888) 483-0118



SHEET SITE LANDSCAPE

PROJECT LOCATION

Novi. MI 48377

03-19-2020 SUBMIT FOR SITE PLAN RVIL. 03-02-2020 RVSD PER CMNTS. 01-23-2020 SITE PLAN APPRO

S.D. S.D.

S.D. 01-10-2020

1/16" = 1 EO"

DPD 152002 LP-1

Landscape Waivers Requested:

- Contiguous Space Limit (Zoning Sec 5.5.3C.ii) Max 15 spaces Proposed 18 due to
- existing parking lot condition.


 Perimeter Parking Canopy Trees (Zoning Sec 5.5.3C.ii) Required 21 trees Proposed 8 trees due to existing conditions.

- Proposed 8 trees due to existing conditions. Adjacent to R.O.W. (Sec 5.5 B) Required Berm No berm due to existing condition and landscaping no change. Grencheth Screening (Sec 5.5.3 B.ii) 20 ft. Width Required None proposed due to existing lot conditions no change. Grencheth Screening (Sec 5.5.3 B.ii) Berm Crest & Width None proposed due to existing lot conditions no change. Grencheth Screening (Sec 5.5.3 B.ii) Ganopy Trees 4 Trees Required. 2 existing trees to remain due to existing lot conditions no change. Grencheth Screening (Sec 5.5.3 B.ii) Ganopy Trees 7 Trees Required None proposed due to existing lot conditions no change.

NOVI PLANTING DETAILS


















W. 14 MILE ROAD 120' WIDE PUBLIC R.O.W. 4-LANES ASPHALT ROADWAY

ORDINANCE REQUIREMENT MAP

SCALE: 1" = 30'





LANDSCAPE DATA

R.O.W. Greenhelt		PARKING LOT	
14 Mile Road Frontage:	147 In. ft.	INTERIOR PARKING LOT LANDSCAPING	
(200 in. ft 21 in. ft 32 in. ft. = 147 in. ft	L)	Total Parking Area:	21.955 s.f.
Canopy/Evergreen Trees Req.:	5 Trees	Required Landscape Area:	
(1 Tree/ 35 In. ft.)		V.U.A. x 0.075 s.f. (up to 50,000 s.f.):	1,647 s.f.
Canopy/ Evergreen Trees Prov.:	*None	(21,879 s.f. x 0.075)	
Sub-Canopy Trees Req.:	8 Trees		
(1 Tree/20 In. ft.)		Total s.f. of Landscape Area Prov.:	1,791 s.f.
Sub-Canopy Trees Prov.:	*None		
*Note: Existing parking lot directly adjace	nt to R.O.W	Parking Lot Tree Requirement:	
no space for required plantings. All exis	ting plants to	Total Trees Required (1 per 200 s.f.):	9 Trees
		Existing Trees:	4 Trees
Street Trees		Total Trees Provided:	5 Trees
Twelve Mile Road Frontage:	101 In. ft.	-	
(200 l.f. less 51 l.f + 48 l.f.)			
(1 Tree/ 35 In. ft.)		PARKING PERIMETER LANDSCAPING	
Trees Required:	3 Trees	Parking Lot Perimeter:	728 l.f.
		Canopy/Evergreen Trees Req.:	21 Trees
Total Trees Provided:	3 Trees	(1 Tree/ 35 In. ft.)	
		Trees Provided:	
BUILDING		Existing Trees:	8 Trees*
FOUNDATION PERIMETER LANDSCAPING		 Note: North perimeter is existing R.O.W.; west perimeter is utility easement; and 	
Building Perimeter:	373 l.f.	east perimeter is property line.	
Landscape Area Req.:	2,984 s.f.		
(Building Perimeter x 8.0')			

3.042 s.f.



NOT TO BE USED AS CONSTRUCTION DRAWING





Orman Engineering, LLC 5476 Vivian Lane Waterford, MI 48327 phone: 248.682.6001 email: alex@ormanengineering.

PROJECT

39465 W. 14 Mile Rd. Novi, MI 48377

Robert A. Clemente Phone: (248) 859-3900 Fax: (888) 483-0118



LANDSCAPE REQUIREMENTS/ CITY SPECS.

PROJECT LOCATION 39465 W. 14 Mile Rd. Novi, MI 48377

03-19-2020 SUBMIT FOR SITE PLAN RVM. 03-02-2020 RVSD PER CMNTS. 01-23-2020 SITE PLAN APPRO

LP-2 DPD 152002

01-10-2020

SD



CENTER INS INTERIOR PLAN SH ASSOCIATES SERBUSH.COM







D-Series Size 1

General Note

A LITHONIA


- . SEE SCHEDULE FOR LUMINAIRE MOUNTING HEIGHT.
 . SEE LUMINAIRE SCHEDULE FOR LIGHT LOSS FACTOR.
 . CALCULATIONS ARE SHOWN IN FOOTCANDLES AT: GRADE
- 4. HOURS OF OPERATION ARE 6PM TO 7:30AM 5. ELECTRICAL SERVICE TO LIGHT FIXTURES SHALL BE PLACED UNDERGROUND
- FLASHING LIGHT SHALL NOT BE PERMITTED
 ONLY NECESSARY LIGHTING FOR SECURITY PURPOSES & LIMITED OPERATIONS SHALL BE PERMITTED AFTER A SITE'S HOURS OF OPERATION

THE ENGINEER AND/OR ARCHITECT MUST DETERMINE APPLICABILITY OF THE LAYOUT TO EXISTING / FUTURE FIELD CONDITIONS. THIS LIGHTING LAYOUT REPRESENTS ILLUMINATION LEVELS CALCULATED FROM LABORATORY DATA TAKEN UNDER CONTROLLED CONDITIONS IN ACCORDANCE WITH ILLUMINATING ENGINEERING SOCIETY APPROVED. CONDITIONS IN ACCURANCE WITH LIDMINATING REGINEERING SOLLET APPROVED WHETHODS. ACTUAL PERFORMANCE OF ANY MANUFACTURER'S LUMINAIRE MAY VARY DUE TO VARIATION IN ELECTRICAL VOLTAGE, TOLERANCE IN LAMPS, AND OTHER VARIABLE FIELD CONDITIONS. MOUNTING HEIGHTS INDICATED ARE FROM GRADE AND/OR FLOOR UP.

THESE LIGHTING CALCULATIONS ARE NOT A SUBSTITUTE FOR INDEPENDENT ENGINEERING ANALYSIS OF LIGHTING SYSTEM SUITABILITY AND SAFETY. THE ENGINEER AND/OR ARCHITECT

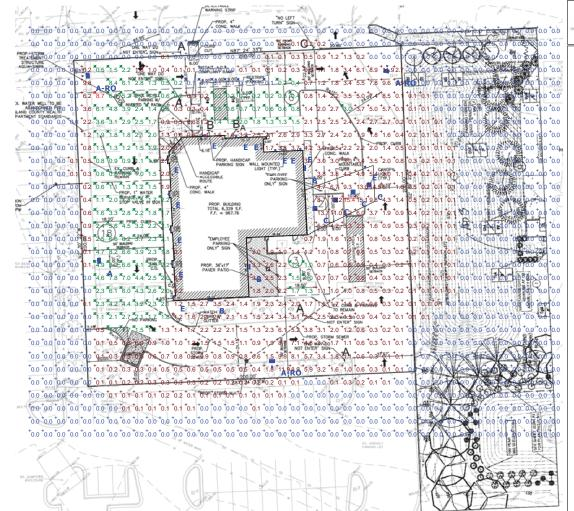
IS RESPONSIBLE TO REVIEW FOR MICHIGAN ENERGY CODE AND

UNLESS EXEMPT, PROJECT MUST COMPLY WITH LIGHTING CONTROLS REQUIRMENTS DEFINED IN ASHRAE 90.1 2013. FOR SPECIFIC INFORMATION CONTACT GBA CONTROLS GROUP AT ASCAGGASSERUSH.COM 07.34-266-670.

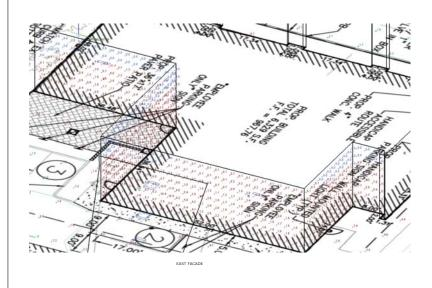


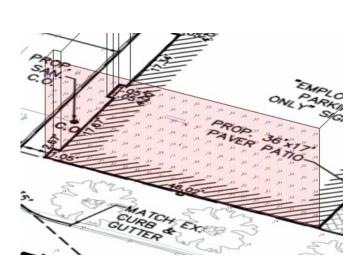
Description	Symbol	Avg	Max	Min	Max/Min	Avg/Min	Avg/Max
EAST FACADES		1.4 fc	52.7 fc	0.0 fc	N/A	N/A	0.0:1
NORTH FAACADES		0.3 fc	2.3 fc	0.0 fc	N/A	N/A	0.1:1
PARKING	*	2.3 fc	8.7 fc	0.1 fc	87.0:1	23.0:1	0.3:1
SITE	+	0.9 fc	15.4 fc	0.0 fc	N/A	N/A	0.1:1
SOUTH FACADE	+	0.8 fc	50.7 fc	0.0 fc	N/A	N/A	0.0:1
WEST FACADES		0.1 fc	1.5 fc	0.0 fc	N/A	N/A	0.1:1

Symbol	Label	QTY	Catalog Number	Description	s per Lamp	LLF	Watta ge	Lamp	MOUN NG HEIGH
-	А	1	DSX0 LED P7 40K BLC MVOLT	DSX0 LED P7 40K BLC MVOLT	15050	0.9	166	LED	18'
	A-RO	3	DSX0 LED P7 40K LCCO MVOLT	DSX0 LED P7 40K LCCO MVOLT	11199	0.9	166	LED	18'
	В	3		DSXW1 LED WITH (2) 10 LED LIGHT ENGINES, TYPE TFTM OPTIC, 4000K, @ 700mA.	5554	0.9	45.7	LED	12'
	С	4	CNY LED P1 40K MVOLT	Contractor Select CNY LED Canopy P1=4,500Im	4476	0.9	35.36	LED	11'
0	Е	12	22379 K3	22 379 K3	543	0.9	10	LED 7,7W	13'

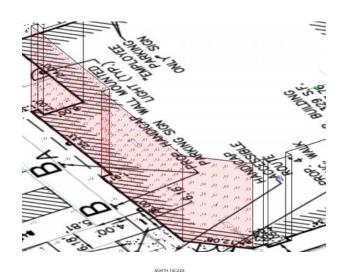


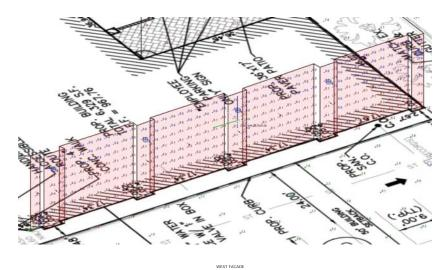
Designer DB/NAE Date 1/20/2020 REV. 2/28/20 Scale Not to Scale Drawing No. #20-46551-V2 1 of 2





SOUTH FACADE





Designer
DB/NAE
Date
1/20/2020
REV. 2/28/20
Scale
Not to Scale
Drawing No.
#20-46551-V2
2 of 2