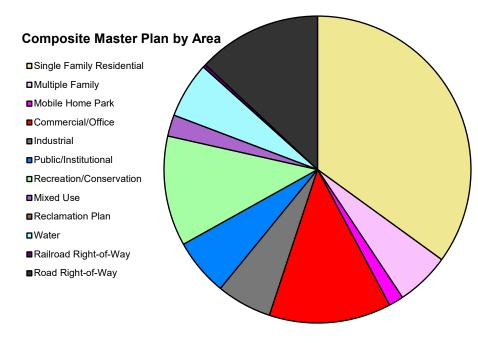


Land Use	Area (ac.)	Area (%)
Single Family Residential	7,002.1	35.0%
Multiple Family	1,137.7	5.7%
Mobile Home Park	313.7	1.6%
Commercial/Office	2,572.9	12.9%
Industrial	1,167.4	5.8%
Public/Institutional	1,202.4	6.0%
Recreation/Conservation	2,323.8	11.6%
Mixed Use	451.0	2.3%
Reclamation Plan		
Water	1,175.4	5.9%
Railroad Right-of-Way	66.4	0.3%
Road Right-of-Way	2,606.3	13.0%
Total	20,019.0	100.0%



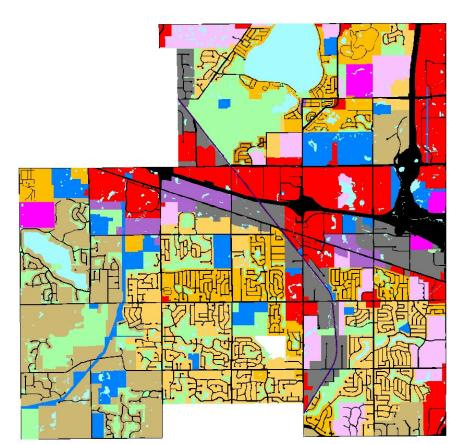
For more information, maps, or questions about this data, please contact Oakland County Economic Development at (248) 858-0720.

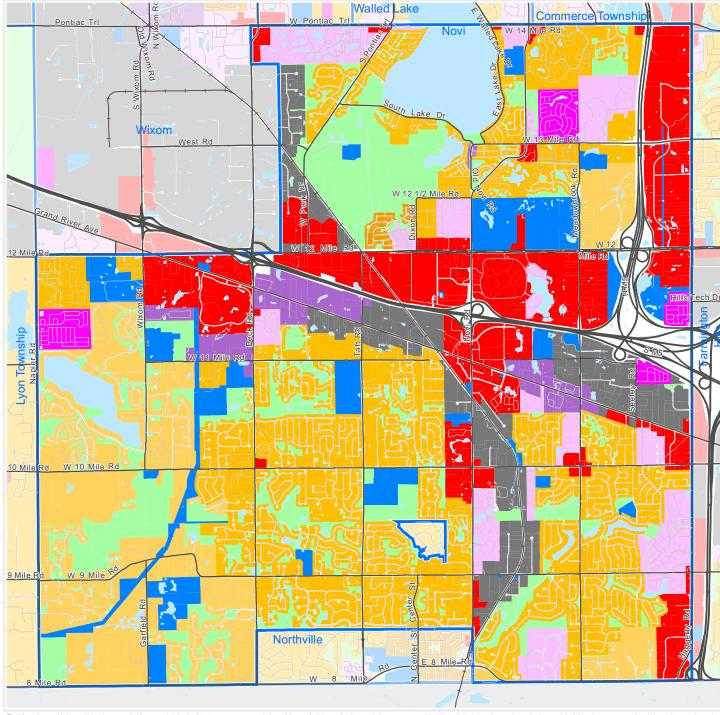
These statistics represent a generalized future land use based on each community's master plan. Right-of-way and water figures are based on existing conditions.

City of Novi

Composite Master Plan Statistics

Single Family by Lot Size	Area (ac.)	Area (%)
10 acres or greater		
5 to 9.9 acres		
2.5 to 4.9 acres		
1 to 2.4 acres	2,476.0	35.4%
14,000 to 43,559 sq. ft.	2,629.1	37.5%
8,000 to 13,999 sq. ft.	1,848.1	26.4%
Less than 8,000 sq. ft.	48.9	0.7%
Single Family Sub-total	7,002.1	100.0%









The information provided herewith has been compiled from recorded deeds, plats, tax maps, surveys and other public records. It is not a legally recorded map or survey and is not intended to be used asone. Users should consult the information sources mentioned above when questions arise.

Map created on January 9, 2023